Cranfield Environment Centre

Publications List

Maps and Books

Technical and Research Reports

Digital Data and Software



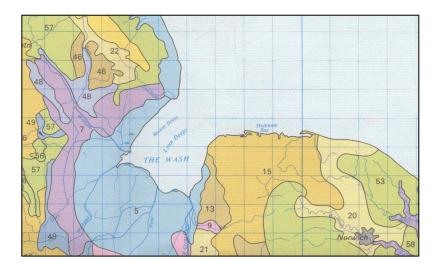


Soil Maps, Books and Information Resources

All of the Cranfield Environment Centre's (CEC) printed maps and associated books have been categorised into national, regional and local sectors. When deciding which map will be most suitable, the main consideration should be the purpose for which it will be used, as the intricacy of soil mapping varies between large and small scale maps. The patterns of the different soils are extremely complex and are more difficult to represent on smaller scale maps. The level of soil mapping detail required will therefore determine the most suitable map scale and the necessary map and/or book.

National Scale

The national scale maps are representative of England and Wales and are useful for viewing the country on a regional basis.



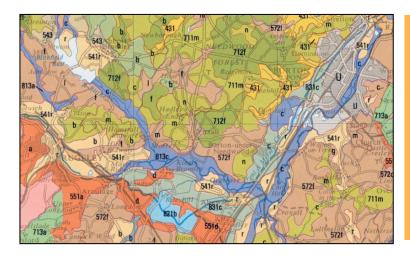
The 1:1,000,000 and 1:625,000 maps available clearly illustrate the soil type distribution and are useful for planning and educational purposes.

The legends printed on the 1:1,000,000 scale soil maps list the dominant soil group, map symbol, associated soil groups, parent material, relief, land use and characteristics of dominant and associated soils.

 $(1:1\ 000\ 000)$

Regional Scale

The National Soil Map is available in six sheets covering England and Wales at a regional scale of 1:250,000. The associated regional Bulletin adds valuable information and is designed to meet the needs of readers with a deeper interest in soils of the region.



The provision of keys, profile descriptions and references will help those who require more specific information on soils.

The contents provided in the Bulletin include a description of region, soil background, soil formation, soil classification, detailed description of the soil associations, land drainage and agricultural and forestry interpretations.

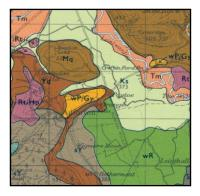
(1:250,000)

Local Scale

The local maps cover smaller areas in much greater detail. These larger-scale maps are suitable for more accurate and precise analyses and are useful for fieldwork, orienteering, research purposes and farm, woodland, estate and nature reserve management.

Maps are available at: 1:25,000, 1:50,000, 1:63,360 (1" to 1 mile), 1:100,000 and 1:250,000 scales.

1:63,360



From 1939 to 1966, mapping was carried out at a scale of 1:63,360 (1" to 1 mile). The areas mapped were selected to represent typical landscape types, soil problems, complexity of soil pattern and land use.

About 10% of England and Wales is mapped at this scale. Each map sheet covers 663 km² and 25 of these sheets have been published.

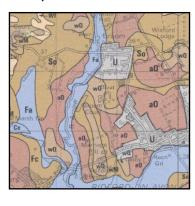
1:25,000



Between 1966 and 1979, mapping was carried out at a 1:25,000 scale. More than 100 of these maps have been published together with accompanying books.

The distribution of the areas selected corresponds with the Ordnance Survey 10x10km 1:25,000 series. Mapping at this scale clearly relates soil type to individual fields depicted on the base map. The choice of mapped areas was based on their pedological, geomorphological and scientific agricultural interest, to represent wider districts with similar environments.

1:50,000



The period 1983 to 1985 resulted in the publication of five 1:50,000 maps, each of 1,600 km².

The mapping procedures employed were similar to those used earlier for other local maps. However, the average density of observations was reduced proportionally.

These maps were published with accompanying descriptive

These maps were published with accompanying descriptive memoirs.

The books associated with these local maps supply information regarding the map region and detail aspects such as geology, soil parent materials, relief and drainage, climate, soil survey methods, soil classification, soil map units, agriculture and land use. The numerous soil series in the area are discussed at length.

National Scale

1:1,000,000 scale, coloured	Book / map reference	Book with map(s)	Map sold separately
Land Use Capability map of England and Wales: folded or flat			£12
Estimation of Run-off Potential of River Catchments from Soil Survey by F.A.K. Farquharson, D. Mackney, M.D. Newson and	SS11	£22	
A.J. Thomasson Winter Rain Acceptance Potential, England and Wales: folded or flat			£12
Soil Suitability for Grassland, England and Wales: folded or flat			£12
Accumulated Temperature, England and Wales: folded or flat	TM15*	£35	£12
Average Maximum Potential Cumulative Soil Moisture Deficit, England and Wales: folded or flat	TM15*	£35	£12
Wind Exposure, England and Wales: folded or flat	TM15*	£35	£12
1:1,000,000 scale, outline			
Soil map of England and Wales: flat. Shop soiled copies only			£8
Median Accumulated Temperature above 0°C January to June: flat	TM16≠	£35	£12
Mean Maximum Potential Soil Moisture Deficit: folded or flat	TM16≠	£35	£12
Mean Potential Soil Moisture Deficit, Adjusted for Winter Wheat: flat	TM16≠	£35	£12
Median Duration of Field Capacity: folded or flat	TM16≠	£35	£12
1:625,000 scale, coloured			
Soil Associations of the West Midlands: folded			£12
Bioclimatic Classification, England and Wales: folded or flat	TM15*	£35	£12
Risk of Soil Erosion in England and Wales, by Water on Land under Winter Cereal Cropping: folded or flat			£22
Lowland Peat in England and Wales: Ed. R.G.O. Burton and J.M. Hodgson	SS15	£36	
1:100,000 outline map, Lowland Peat in England and Wales			£18

^{*≠} See table below

Associated books	Book / map reference	Book with map(s)
Climatic Classification of England and Wales by V.C. Bendelow and R. Hartnup (with four maps)	TM15	£35
An Agroclimatic Databank for England and Wales by R.J.A. Jones and A.J. Thomasson (with four maps)	TM16	£35

Regional Scale

	Book / map	Book	Мар
	reference		
Soils and their use in Northern England	B10	£55	
(Cleveland, Cumbria, Durham, Humberside, Northumberland,			
North Yorkshire, Tyne and Wear, South Yorkshire, West			040
Yorkshire)	1		£18
Northern England: flat or folded, 1:250,000 scale			
Soils and their use in Wales	B11	£55	
(Clwyd, Dyfed, Gwent, Gwynedd, Mid Glamorgan, Powys, South			
Glamorgan, West Glamorgan)	2		£18
Wales: flat or folded, 1:250,000 scale		055	210
Soils and their use in Midland and Western England	B12	£55	
(Cheshire, Derbyshire, Greater Manchester, Hereford and			
Worcester, Lancashire, Leicestershire, Merseyside,			
Nottinghamshire, Shropshire, Staffordshire, Warwickshire, West Midlands)			
Midland and Western England: flat or folded, 1:250,000 scale	3		£18
Soils and their use in Eastern England	B13	£55	
(Bedfordshire, Cambridgeshire, Essex, Hertfordshire,	510	200	
Lincolnshire, Norfolk, Northamptonshire, Suffolk)			
Eastern England: flat, 1:250,000 scale	4		£18
Soils and their use in South West England	B14	£55	
(Avon, Cornwall, Devon, Dorset, Gloucestershire, Somerset,			
Wiltshire)			
South West England: flat, 1:250,000 scale	5		£18
Soils and their use in South East England	B15	£55	£18
(Berkshire, Buckinghamshire, East Sussex, Hampshire, Isle of			Please note
Wight, Kent, Oxfordshire, Surrey, West Sussex)	6		this is a print
South East England: 1:250,000 scale	6		that we plot out for you,
			as all our
			stock of the
			original pre-
			printed maps
			have gone.

Other	Book / map reference	Book	Мар
Included with each of the above maps is one copy of the national soil legend booklet. Additional soil legends, flat or booklet		£5	
1:250,000 national soil map, atlas set as flat sheets.	1-6		£85 map set, plus legend

Avon	Book / map reference	Book with map(s)	Map sold separately
Soils of the Southern Cotswolds by D.C. Findlay 1:63,360 coloured soil map (Malmesbury and Bath)	M22 251 and 265	£40	£18
Bedfordshire			
Soils in Bedfordshire I (Biggleswade) by P.S. Wright	R112	£20	
1:25,000 outline soil map	TL14		£12
1:63,360 outline soil map (Bedford and Luton)	147		£18
Berkshire			
Soils of Berkshire by M.G. Jarvis, J. Hazelden and D. Mackney 1:250,000 coloured soil map 1:250,000 outline land use capability map	B8	£42	£18 £12
Soils of the Reading District by R.A. Jarvis 1:63,360 coloured soil map	M13 268	£40	£18
Soils of the Wantage and Abingdon District by M.G. Jarvis 1:63,360 coloured soil map 1:63,360 coloured land use capability map	M20 253 "	£40	£18 £18
Buckinghamshire			
Soils in Buckinghamshire/Berkshire I (Marlow) by D. Mackney 1:25,000 outline soil map 1:25,000 outline land use capability map	R92 SU88 "	£29	£12 £12
Cambridgeshire			
Soils of the district around Cambridge by C.A.H. Hodge and R.S. Seale	M8 188	£40	£18
1:63,360 coloured soil map (Cambridge)		0.10	210
Soils of the Ely District by R.S. Seale 1:63,360 coloured soil map	M21 173	£40	£18
Soils of the Chatteris District by R.S. Seale 1:10 560 aerial mosaic base maps (Chatteris)	SS9 TL38 NW, NE, SW, SE	£36	£7 each
Soils of the Cambridge and Ely District by R.S. Seale and C.A.H. Hodge	SS10	£40	
1:63,360 outline soil map	135		£18
Soils in Cambridgeshire I (Stilton) by R.G.O. Burton and R.S. Seale 1:25,000 coloured soil map 1:25,000 coloured land use capability map	R65 TL18E/28W "	£39	£18 £18
Soils in Cambridgeshire II (Barnack) by R.G.O. Burton 1:25,000 coloured soil map 1:25,000 coloured land use capability map	R69 TF00E/10W "	£39	£18 £18
Soils in Cambridgeshire III (Linton) by R.G.O. Burton 1:25,000 outline soil map	R94 TL54	£20	£12
Soils in Cambridgeshire IV (Royston) by R.S. Seale 1:25,000 outline soil map	R105 TL34	£20	£12
Soils in Cambridgeshire V (Papworth Everard) by P.S. Wright 1:25,000 outline soil map	R109 TL26	£20	£12
Cheshire			
Soils of Cheshire by R.R. Furness 1:250,000 coloured soil map	B6	£42	£12
Soils of the Liverpool District by G.R. Beard, T.R.E. Thompson and J.W. Lea	M25	£40	
1:50 000 coloured soil map	108		£18
Soils in Cheshire I (Crewe West) by R.R. Furness 1:25,000 outline soil map	R5 SJ65	£24	£12

Soils in Cheshire II (Ellesmere Port) by R. R. Furness and S.J.	R17	£24	
King 1:25,000 outline soil map	SJ37		£12
	Book / map	Book	Map sold
Cheshire (continued)	reference	with map(s)	separately
Soils in Cheshire III (Burwardsley) by S.J. King	R43	£28	040
1:25,000 outline soil map	SJ45E/55W		£12
Clwyd	M4	£40	
Soils and Land Use of the District around Rhyl and Denbigh by D.F. Ball	IVI4	£40	
1:63,360 coloured soil map (Rhyl)	95		£18
1:63,360 coloured soil map (Denbigh)	107		£18
Soils in Clwyd I (Wrexham North) by J.W. Lea and T.R.E.	R48	£24	
Thompson	SJ35		£12
1:25,000 outline soil map			
Soils in Clwyd II (Holywell) by T.R.E. Thompson	R50	£39	0.40
1:25,000 coloured soil map	SJ17		£18 £18
1:25,000 coloured land use capability map	Doc	£24	210
Soils in Clwyd III (Llangollen) by J.W. Lea 1:25,000 outline soil map	R86 SJ24	£24	£12
Cornwall	0024		212
Soils in Cornwall I (Camelford) by S.J. Staines	R34	£33	
1:25,000 outline soil map	SX18	200	£12
1:25,000 outline land use capability map	66		£12
Soils in Cornwall II (Hayle) by S.J. Staines	R57	£39	
1:25,000 coloured soil map	SW53		£18
1:25,000 coloured land use capability map	"		£18
Soils in Cornwall III (The Lizard) by S.J. Staines	R79	£39	040
1:25,000 coloured soil map	SW61, 71, parts of 62,		£18
	72, 81, 82		
Soils of North East Dartmoor by T.R.Harrod	R17	£0	
1:25,000 coloured soil map	SX68/78		£0
Cumbria			
Soils in Westmorland I (Sedgwick) by R.R. Furness and S.J. King	R10	£24	C40
1:25,000 outline soil map	SD58	COO	£12
Soils in Cumbria I (Penrith) by B. Matthews 1:25,000 coloured soil map	R46 NY53	£39	£18
1:25,000 coloured soli map	"		£18
Soils in Cumbria II (Longtown) by I.N.L. Kilgour	R59	£39	
1:25,000 coloured soil map	NY36/37S		£18
1:25,000 coloured land use capability map	"		£18
Soils in Cumbria III (Brampton) by I.N.L. Kilgour	R83	£26	
1:25,000 coloured soil map	NY56		£18
Soils in Cumbria IV (Abbey Town) by B. Matthews	R84	£24	040
1:25,000 outline soil map	NY14/15		£12
Derbyshire Soile and Lond Line of the District North of Darby by E.M. Bridges	M9	£40	
Soils and Land Use of the District North of Derby by E.M. Bridges 1:63,360 coloured map (Derby)	125	240	£18
Soils in Derbyshire II (Melbourne) by M.J. Reeve	R27	£28	
1:25,000 outline soil map	SK32E/42W		£12
1:25,000 outline soil map (Tideswell)	SK17		£12
1:25,000 outline land use capability map	"		£12
Devon			
Soils of the Exeter District by B. Clayden	M16	£40	046
1:63,360 coloured soil map (Exeter and Newton Abbot)	325 and 339		£18

Soils of the Middle Teign Valley District by B. Clayden	B1	£42	
Cons of the Wildele Peight Valley District by B. Clayderi	part of SX78,		
1:25,000 coloured soil map	79, 88, 89		£12
Soils in Devon I (Honiton) by T.R. Harrod	R9	£33	
1:25,000 outline soil map	ST10		£12
1:25,000 outline land use capability map	"		£12
Soils in Devon II (Ivybridge) by T.R. Harrod, D.V. Hogan and S.J.	R39	£33	
Staines			
1:25,000 outline soil map	SX65		£12
1:25,000 outline land use capability map	-		£12
	Book / map	Book	Map sold
Devon (continued)	reference	with	separately
Caile in Davier III /Tavieta de) hu D.V. He non	DAA	map(s)	
Soils in Devon III (Tavistock) by D.V. Hogan	R44 SX47	£35	£18
1:25,000 coloured soil map	"		£18
1:25,000 coloured land use capability map	R47	£35	210
Soils in Devon IV (Holsworthy) by T.R. Harrod	SS30	£35	£18
1:25,000 coloured soil map 1:25,000 coloured land use capability map	"		£18
	R70	£39	2.0
Soils in Devon V (Chulmleigh) by T.R. Harrod 1:25,000 coloured soil map	SS61	£39	£18
1:25,000 coloured soil map 1:25,000 coloured land use capability map	"		£18
Soils in Devon VI (Brayford) by D.V. Hogan	R71	£35	
1:25,000 coloured soil map	SS63	233	£18
1:25,000 coloured soil map	"		£18
Soils in Devon VII (Lynton) by D.V. Hogan and T.R. Harrod	R78	£30	
1:25,000 coloured soil map	SS74	200	£18
Soils in Devon VIII (Culm Valley) by D.V. Hogan	R110	£20	
1:25,000 outline soil map	ST01	220	£12
Dyfed			
Soils of North Cardiganshire by C.C. Rudeforth	M15	£40	
1:63,360 coloured soil map (Aberystwyth)	163		£18
1:63,360 coloured soil map (Llanilar)	178		£18
Soils, Land Classification and Land Use of West and Central	SS6	£22	
Pembrokeshire by C.C. Rudeforth and R.I. Bradley			
1:250,000 dot maps, West and Central Pembrokeshire soil and			£7
land use (four maps)			
Soils in Dyfed I (Llangendeirne) by B. Clayden and G.D. Evans	R20	£24	
1:25,000 outline soil map	SN41		£12
Soils in Dyfed II by C.C. Rudeforth	R24	£35	
1:25,000 outline soil map (Pembroke)	SM90		£12
1:25,000 outline soil map (Haverfordwest)	SM91		£12
Soils in Dyfod III (Eglywygyny) by D.I. Brodley	R38	£24	
Soils in Dyfed III (Eglwyswrw) by R.I. Bradley			
1:25,000 outline soil map	SN13		£12
1:25,000 outline soil map Soils in Dyfed IV (Llandeilo) by P.S. Wright	SN13 R61	£39	
1:25,000 outline soil map Soils in Dyfed IV (Llandeilo) by P.S. Wright 1:25,000 coloured soil map	SN13		£18
1:25,000 outline soil map Soils in Dyfed IV (Llandeilo) by P.S. Wright 1:25,000 coloured soil map 1:25,000 coloured land use capability map	SN13 R61 SN62	£39	
1:25,000 outline soil map Soils in Dyfed IV (Llandeilo) by P.S. Wright 1:25,000 coloured soil map 1:25,000 coloured land use capability map Soils in Dyfed V (Llechryd) by R.I. Bradley	SN13 R61 SN62 "		£18 £18
1:25,000 outline soil map Soils in Dyfed IV (Llandeilo) by P.S. Wright 1:25,000 coloured soil map 1:25,000 coloured land use capability map Soils in Dyfed V (Llechryd) by R.I. Bradley 1:25,000 coloured soil map	SN13 R61 SN62	£39	£18 £18
1:25,000 outline soil map Soils in Dyfed IV (Llandeilo) by P.S. Wright 1:25,000 coloured soil map 1:25,000 coloured land use capability map Soils in Dyfed V (Llechryd) by R.I. Bradley 1:25,000 coloured soil map 1:25,000 coloured land use capability map	R61 SN62 " R63 SN24	£39	£18 £18
1:25,000 outline soil map Soils in Dyfed IV (Llandeilo) by P.S. Wright 1:25,000 coloured soil map 1:25,000 coloured land use capability map Soils in Dyfed V (Llechryd) by R.I. Bradley 1:25,000 coloured soil map 1:25,000 coloured land use capability map Soils in Dyfed VI (Llangadog) by P.S. Wright	R61 SN62 " R63 SN24	£39	£18 £18 £18 £18
1:25,000 outline soil map Soils in Dyfed IV (Llandeilo) by P.S. Wright 1:25,000 coloured soil map 1:25,000 coloured land use capability map Soils in Dyfed V (Llechryd) by R.I. Bradley 1:25,000 coloured soil map 1:25,000 coloured land use capability map Soils in Dyfed VI (Llangadog) by P.S. Wright 1:25,000 coloured soil map	R61 SN62 " R63 SN24 " R74 SN72	£39 £35 £26	£18 £18
1:25,000 outline soil map Soils in Dyfed IV (Llandeilo) by P.S. Wright 1:25,000 coloured soil map 1:25,000 coloured land use capability map Soils in Dyfed V (Llechryd) by R.I. Bradley 1:25,000 coloured soil map 1:25,000 coloured land use capability map Soils in Dyfed VI (Llangadog) by P.S. Wright 1:25,000 coloured soil map Soils in Dyfed VII (Llanelli North) by P.S. Wright	R61 SN62 " R63 SN24 " R74 SN72	£39	£18 £18 £18 £18
1:25,000 outline soil map Soils in Dyfed IV (Llandeilo) by P.S. Wright 1:25,000 coloured soil map 1:25,000 coloured land use capability map Soils in Dyfed V (Llechryd) by R.I. Bradley 1:25,000 coloured soil map 1:25,000 coloured land use capability map Soils in Dyfed VI (Llangadog) by P.S. Wright 1:25,000 coloured soil map	R61 SN62 " R63 SN24 " R74 SN72	£39 £35 £26	£18 £18 £18
1:25,000 outline soil map Soils in Dyfed IV (Llandeilo) by P.S. Wright 1:25,000 coloured soil map 1:25,000 coloured land use capability map Soils in Dyfed V (Llechryd) by R.I. Bradley 1:25,000 coloured soil map 1:25,000 coloured land use capability map Soils in Dyfed VI (Llangadog) by P.S. Wright 1:25,000 coloured soil map Soils in Dyfed VII (Llanelli North) by P.S. Wright	R61 SN62 " R63 SN24 " R74 SN72	£39 £35 £26	£18 £18 £18 £18
1:25,000 outline soil map Soils in Dyfed IV (Llandeilo) by P.S. Wright 1:25,000 coloured soil map 1:25,000 coloured land use capability map Soils in Dyfed V (Llechryd) by R.I. Bradley 1:25,000 coloured soil map 1:25,000 coloured land use capability map Soils in Dyfed VI (Llangadog) by P.S. Wright 1:25,000 coloured soil map Soils in Dyfed VII (Llanelli North) by P.S. Wright	R61 SN62 " R63 SN24 " R74 SN72	£39 £35 £26	£18 £18 £18 £18

Essex			
Soils of Essex I (Harold Hill) by R.G. Sturdy	R7	£43	
1:25,000 outline soil map	TQ59		£12
1:25,000 outline land use capability map	"		£12
1:25,000 outline soil drainage map	"		£12
Soils in Essex II (Burnham-on-Crouch) by R.G. Sturdy	R40	£37	
1:25,000 outline soil map	TQ99		£12
1:25,000 outline land use capability map	"		£12
Soils in Essex III (Little Waltham) by R.H. Allen and R.G. Sturdy	R62	£39	
1:25,000 coloured soil map	TL71		£18
1:25,000 coloured land use capability map			£18
Soils in Essex IV (Weeley) by R.G. Sturdy and R.H. Allen	R67	£39	
1:25,000 coloured soil map	TM12		£18
1:25,000 coloured land use capability map			£18
	Book / map	Book	Map sold
Essex (continued)	reference	with	separately
Soils in Essex V (Halstead) by R.H. Allen and R.G. Sturdy	R95	map(s) £20	
1:25,000 outline soil map	TL83	220	£12
1:63,360 outline soil map (Saffron Walden)	148		£18
Glamorgan	140		210
Soils of the Vale of Glamorgan by C.B. Crampton	M18	£40	
1:63,360 coloured map (Bridgend)	261/2	240	£18
1:63,360 coloured map (Cardiff)	263		£18
Gloucestershire			
Soils of the Southern Cotswolds by D.C. Findlay	M22	£40	
1:63,360 coloured map (Malmesbury and Bath)	251 and 265	240	£18
Soils in Gloucestershire I (Norton) by D.W. Cope	R13	£24	
1:25,000 outline soil map	SO82	~~!	£12
Soils in Gloucestershire II (Stow-on-the-Wold) by F.M. Courtney	R52	£26	
and D.C. Findlay			
1:25,000 coloured soil map	SP12		£18
Soils in Gloucestershire III (Cinderford) by G.J.N. Colborne	R73	£30	
1:25,000 coloured soil map	SO61		£18
Soils in Gloucestershire IV (Newent) by D.W. Cope	R93	£24	
1:25,000 outline soil map	SO72		£12
Greater Manchester			
Soils of the Liverpool District by G.R. Beard, T.R.E. Thompson	M25	£40	
and J.W. Lea			
1:50 000 coloured soil map	108		£18
Gwynedd			
County of Anglesey, Soils and Agriculture, by E. Roberts	M3	£40	
1:63,360 coloured map, Anglesey	106		£18
Soils and Land Use of the District around Bangor and Beaumaris	M5	£40	
by D.F. Ball	0.4		040
1:63,360 coloured soil map (Beaumaris)	94 106		£18 £18
1:63,360 coloured soil map (Bangor)			
1:63,360 coloured soil map (Pwllheli)	115		£18
Hampshire All (A) A D MA III A D	D440	000	
Soils in Hampshire I (New Alresford) by W.A.D. Whitfield	R116	£20	610
1:25,000 outline soil map	SU53		£12
Hanafand and Managatan			
Hereford and Worcester	MOA	C40	
Soils of Worcester and the Malverns District by G.R. Beard, D.W.	M24	£40	
Cope, R.J.A. Jones, R.C. Palmer and W.A.D. Whitfield			
1:50 000 coloured soil map	150		£18
	.00		~.0

Soils in Herefordshire I (Hereford South) by J.M. Hodgson and	R2	£24	
R.C. Palmer	SO53		£12
1:25,000 outline soil map			£IZ
Soils in Herefordshire II (Ross-on-Wye) by W.A.D. Whitfield	R3	£20	C40
1:25,000 outline soil map	SO52	004	£12
Soils in Herefordshire III (Staunton-on-Wye) by R.C. Palmer	R11 SO34	£24	£12
1:25,000 outline soil map		004	£1Z
Soils in Worcestershire I (Kidderminster) by J.M. Hollis and J.	R18	£24	
Hodgson	SO87		£12
1:25,000 outline soil map Soils in Herefordshire IV (Malvern) by R.C. Palmer	R36	£29	212
1:25,000 outline soil map	SO74	LZ9	£12
1:25,000 outline soil map	"		£12
Soils in Hereford and Worcester I (Worcester) by R.C. Palmer	R76	£37	
1:25,000 coloured soil map	SO85/95	201	£18
1.20,000 coloured con map	Book / map	Book	Map sold
Hertfordshire	reference	with	separately
		map(s)	
1:250,000 coloured soil map			£7
Humberside			
Soils of the Market Weighton District by S.J. King and R.I. Bradley	M26	£40	
1:50 000 coloured soil map	106		£18
Soils in Humberside I (Brandesburton) by R.R. Furness	R82	£26	
1:25,000 coloured soil map	TA14		£18
Soils in Humberside II (Fridaythorpe) by R.R. Furness and S.J.	R97	£20	0.40
King	SE85		£12
1:25,000 outline soil map			
Kent			
Kent Soils of Kent by S.J. Fordham and R.D. Green	B9	£50	C40
Kent Soils of Kent by S.J. Fordham and R.D. Green 1:250,000 coloured soil map	B9	£50	£18
Kent Soils of Kent by S.J. Fordham and R.D. Green 1:250,000 coloured soil map 1:250,000 outline land use capability map	B9	£50	£12
Kent Soils of Kent by S.J. Fordham and R.D. Green 1:250,000 coloured soil map 1:250,000 outline land use capability map 1:250,000 outline map of ease of cultivation classes	B9	£50	
Kent Soils of Kent by S.J. Fordham and R.D. Green 1:250,000 coloured soil map 1:250,000 outline land use capability map 1:250,000 outline map of ease of cultivation classes 1:250,000 outline map of winter rain acceptance potential	B9	£50	£12 £12
Kent Soils of Kent by S.J. Fordham and R.D. Green 1:250,000 coloured soil map 1:250,000 outline land use capability map 1:250,000 outline map of ease of cultivation classes 1:250,000 outline map of winter rain acceptance potential 1:250,000 outline map of types of soil water regime			£12 £12 £12
Kent Soils of Kent by S.J. Fordham and R.D. Green 1:250,000 coloured soil map 1:250,000 outline land use capability map 1:250,000 outline map of ease of cultivation classes 1:250,000 outline map of winter rain acceptance potential 1:250,000 outline map of types of soil water regime Soils in Kent I (Ashford) by R.D. Green and S.J. Fordham	R14	£50	£12 £12 £12 £12
Kent Soils of Kent by S.J. Fordham and R.D. Green 1:250,000 coloured soil map 1:250,000 outline land use capability map 1:250,000 outline map of ease of cultivation classes 1:250,000 outline map of winter rain acceptance potential 1:250,000 outline map of types of soil water regime Soils in Kent I (Ashford) by R.D. Green and S.J. Fordham 1:25,000 outline soil map			£12 £12 £12
Kent Soils of Kent by S.J. Fordham and R.D. Green 1:250,000 coloured soil map 1:250,000 outline land use capability map 1:250,000 outline map of ease of cultivation classes 1:250,000 outline map of winter rain acceptance potential 1:250,000 outline map of types of soil water regime Soils in Kent I (Ashford) by R.D. Green and S.J. Fordham 1:25,000 outline soil map 1:25,000 outline land use capability map	R14 TR04	£37	£12 £12 £12 £12 £12
Kent Soils of Kent by S.J. Fordham and R.D. Green 1:250,000 coloured soil map 1:250,000 outline land use capability map 1:250,000 outline map of ease of cultivation classes 1:250,000 outline map of winter rain acceptance potential 1:250,000 outline map of types of soil water regime Soils in Kent I (Ashford) by R.D. Green and S.J. Fordham 1:25,000 outline soil map 1:25,000 outline land use capability map Soils in Kent II (Deal) by S.J. Fordham and R.D. Green	R14 TR04 "		£12 £12 £12 £12 £12
Kent Soils of Kent by S.J. Fordham and R.D. Green 1:250,000 coloured soil map 1:250,000 outline land use capability map 1:250,000 outline map of ease of cultivation classes 1:250,000 outline map of winter rain acceptance potential 1:250,000 outline map of types of soil water regime Soils in Kent I (Ashford) by R.D. Green and S.J. Fordham 1:25,000 outline soil map 1:25,000 outline land use capability map Soils in Kent II (Deal) by S.J. Fordham and R.D. Green 1:25,000 outline soil map	R14 TR04	£37	£12 £12 £12 £12 £12
Kent Soils of Kent by S.J. Fordham and R.D. Green 1:250,000 coloured soil map 1:250,000 outline land use capability map 1:250,000 outline map of ease of cultivation classes 1:250,000 outline map of winter rain acceptance potential 1:250,000 outline map of types of soil water regime Soils in Kent I (Ashford) by R.D. Green and S.J. Fordham 1:25,000 outline soil map 1:25,000 outline land use capability map Soils in Kent II (Deal) by S.J. Fordham and R.D. Green 1:25,000 outline soil map 1:25,000 outline land use capability map	R14 TR04 "	£37	£12 £12 £12 £12 £12 £12 £12
Kent Soils of Kent by S.J. Fordham and R.D. Green 1:250,000 coloured soil map 1:250,000 outline land use capability map 1:250,000 outline map of ease of cultivation classes 1:250,000 outline map of winter rain acceptance potential 1:250,000 outline map of types of soil water regime Soils in Kent I (Ashford) by R.D. Green and S.J. Fordham 1:25,000 outline soil map 1:25,000 outline land use capability map Soils in Kent II (Deal) by S.J. Fordham and R.D. Green 1:25,000 outline soil map	R14 TR04 " R15 TR35 " parts TQ91, 92, 93,	£37	£12 £12 £12 £12 £12 £12 £12
Kent Soils of Kent by S.J. Fordham and R.D. Green 1:250,000 coloured soil map 1:250,000 outline land use capability map 1:250,000 outline map of ease of cultivation classes 1:250,000 outline map of winter rain acceptance potential 1:250,000 outline map of types of soil water regime Soils in Kent I (Ashford) by R.D. Green and S.J. Fordham 1:25,000 outline soil map 1:25,000 outline land use capability map Soils in Kent II (Deal) by S.J. Fordham and R.D. Green 1:25,000 outline soil map 1:25,000 outline land use capability map	R14 TR04 " R15 TR35 " parts TQ91, 92, 93, TR01, 02, 03	£37	£12 £12 £12 £12 £12 £12 £12
Soils of Kent by S.J. Fordham and R.D. Green 1:250,000 coloured soil map 1:250,000 outline land use capability map 1:250,000 outline map of ease of cultivation classes 1:250,000 outline map of winter rain acceptance potential 1:250,000 outline map of types of soil water regime Soils in Kent I (Ashford) by R.D. Green and S.J. Fordham 1:25,000 outline soil map 1:25,000 outline land use capability map Soils in Kent II (Deal) by S.J. Fordham and R.D. Green 1:25,000 outline soil map 1:25,000 outline land use capability map 1:25,000 coloured soil map (Romney Marsh)	R14 TR04 " R15 TR35 " parts TQ91, 92, 93, TR01, 02, 03 and 13	£37	£12 £12 £12 £12 £12 £12 £12
Soils of Kent by S.J. Fordham and R.D. Green 1:250,000 coloured soil map 1:250,000 outline land use capability map 1:250,000 outline map of ease of cultivation classes 1:250,000 outline map of winter rain acceptance potential 1:250,000 outline map of types of soil water regime Soils in Kent I (Ashford) by R.D. Green and S.J. Fordham 1:25,000 outline soil map 1:25,000 outline land use capability map Soils in Kent II (Deal) by S.J. Fordham and R.D. Green 1:25,000 outline soil map 1:25,000 outline land use capability map 1:25,000 coloured soil map 1:25,000 coloured soil map (Romney Marsh)	R14 TR04 " R15 TR35 " parts TQ91, 92, 93, TR01, 02, 03 and 13 R37	£37	£12 £12 £12 £12 £12 £12 £12 £13
Soils of Kent by S.J. Fordham and R.D. Green 1:250,000 coloured soil map 1:250,000 outline land use capability map 1:250,000 outline map of ease of cultivation classes 1:250,000 outline map of winter rain acceptance potential 1:250,000 outline map of types of soil water regime Soils in Kent I (Ashford) by R.D. Green and S.J. Fordham 1:25,000 outline soil map 1:25,000 outline land use capability map Soils in Kent II (Deal) by S.J. Fordham and R.D. Green 1:25,000 outline land use capability map	R14 TR04 " R15 TR35 " parts TQ91, 92, 93, TR01, 02, 03 and 13	£37	£12 £12 £12 £12 £12 £12 £12 £13
Soils of Kent by S.J. Fordham and R.D. Green 1:250,000 coloured soil map 1:250,000 outline land use capability map 1:250,000 outline map of ease of cultivation classes 1:250,000 outline map of winter rain acceptance potential 1:250,000 outline map of types of soil water regime Soils in Kent I (Ashford) by R.D. Green and S.J. Fordham 1:25,000 outline soil map 1:25,000 outline land use capability map Soils in Kent II (Deal) by S.J. Fordham and R.D. Green 1:25,000 outline soil map 1:25,000 outline land use capability map 1:25,000 coloured soil map (Romney Marsh) Soils in Kent III (Rainham) by S.J. Fordham and R.D. Green 1:25,000 outline land use capability map	R14 TR04 " R15 TR35 " parts TQ91, 92, 93, TR01, 02, 03 and 13 R37 TQ86	£37 £33	£12 £12 £12 £12 £12 £12 £12 £13
Soils of Kent by S.J. Fordham and R.D. Green 1:250,000 coloured soil map 1:250,000 outline land use capability map 1:250,000 outline map of ease of cultivation classes 1:250,000 outline map of winter rain acceptance potential 1:250,000 outline map of types of soil water regime Soils in Kent I (Ashford) by R.D. Green and S.J. Fordham 1:25,000 outline soil map 1:25,000 outline land use capability map Soils in Kent II (Deal) by S.J. Fordham and R.D. Green 1:25,000 outline land use capability map 1:25,000 outline land use capability map 1:25,000 outline land use capability map 1:25,000 outline soil map (Romney Marsh) Soils in Kent III (Rainham) by S.J. Fordham and R.D. Green 1:25,000 outline soil map 1:25,000 outline land use capability map Soils in Kent IV (Paddock Wood) by J. Hazelden and R.D. Green	R14 TR04 " R15 TR35 " parts TQ91, 92, 93, TR01, 02, 03 and 13 R37 TQ86 "	£37	£12 £12 £12 £12 £12 £12 £12 £12 £12
Soils of Kent by S.J. Fordham and R.D. Green 1:250,000 coloured soil map 1:250,000 outline land use capability map 1:250,000 outline map of ease of cultivation classes 1:250,000 outline map of winter rain acceptance potential 1:250,000 outline map of types of soil water regime Soils in Kent I (Ashford) by R.D. Green and S.J. Fordham 1:25,000 outline soil map 1:25,000 outline land use capability map Soils in Kent II (Deal) by S.J. Fordham and R.D. Green 1:25,000 outline soil map 1:25,000 outline land use capability map 1:25,000 coloured soil map (Romney Marsh) Soils in Kent III (Rainham) by S.J. Fordham and R.D. Green 1:25,000 outline soil map 1:25,000 outline soil map 1:25,000 outline land use capability map Soils in Kent IV (Paddock Wood) by J. Hazelden and R.D. Green 1:25,000 outline soil map	R14 TR04 " R15 TR35 " parts TQ91, 92, 93, TR01, 02, 03 and 13 R37 TQ86	£37 £33	£12 £12 £12 £12 £12 £12 £12 £13
Kent Soils of Kent by S.J. Fordham and R.D. Green 1:250,000 coloured soil map 1:250,000 outline land use capability map 1:250,000 outline map of ease of cultivation classes 1:250,000 outline map of winter rain acceptance potential 1:250,000 outline map of types of soil water regime Soils in Kent I (Ashford) by R.D. Green and S.J. Fordham 1:25,000 outline soil map 1:25,000 outline land use capability map Soils in Kent II (Deal) by S.J. Fordham and R.D. Green 1:25,000 outline soil map 1:25,000 outline land use capability map 1:25,000 outline land use capability map Soils in Kent III (Rainham) by S.J. Fordham and R.D. Green 1:25,000 outline soil map 1:25,000 outline soil map 1:25,000 outline soil map 1:25,000 outline soil map 1:25,000 outline land use capability map Soils in Kent IV (Paddock Wood) by J. Hazelden and R.D. Green 1:25,000 outline soil map Lancashire	R14 TR04 " R15 TR35 " parts TQ91, 92, 93, TR01, 02, 03 and 13 R37 TQ86 "	£37 £33	£12 £12 £12 £12 £12 £12 £12 £12 £12 £12
Soils of Kent by S.J. Fordham and R.D. Green 1:250,000 coloured soil map 1:250,000 outline land use capability map 1:250,000 outline map of ease of cultivation classes 1:250,000 outline map of winter rain acceptance potential 1:250,000 outline map of types of soil water regime Soils in Kent I (Ashford) by R.D. Green and S.J. Fordham 1:25,000 outline soil map 1:25,000 outline land use capability map Soils in Kent II (Deal) by S.J. Fordham and R.D. Green 1:25,000 outline soil map 1:25,000 outline land use capability map 1:25,000 outline land use capability map Soils in Kent III (Rainham) by S.J. Fordham and R.D. Green 1:25,000 outline soil map (Romney Marsh) Soils in Kent IV (Paddock Wood) by J. Hazelden and R.D. Green 1:25,000 outline soil map Lancashire 1:250,000 Lancashire soil association map, 1972 county	R14 TR04 " R15 TR35 " parts TQ91, 92, 93, TR01, 02, 03 and 13 R37 TQ86 "	£37 £33	£12 £12 £12 £12 £12 £12 £12 £12 £12
Kent Soils of Kent by S.J. Fordham and R.D. Green 1:250,000 coloured soil map 1:250,000 outline land use capability map 1:250,000 outline map of ease of cultivation classes 1:250,000 outline map of winter rain acceptance potential 1:250,000 outline map of types of soil water regime Soils in Kent I (Ashford) by R.D. Green and S.J. Fordham 1:25,000 outline soil map 1:25,000 outline land use capability map Soils in Kent II (Deal) by S.J. Fordham and R.D. Green 1:25,000 outline soil map 1:25,000 outline land use capability map 1:25,000 outline land use capability map Soils in Kent III (Rainham) by S.J. Fordham and R.D. Green 1:25,000 outline soil map 1:25,000 outline land use capability map Soils in Kent IV (Paddock Wood) by J. Hazelden and R.D. Green 1:25,000 outline soil map Lancashire 1:250,000 Lancashire soil association map, 1972 county boundary	R14 TR04 " R15 TR35 " parts TQ91, 92, 93, TR01, 02, 03 and 13 R37 TQ86 " R99 TQ64	£37 £33 £30	£12 £12 £12 £12 £12 £12 £12 £12 £12 £12
Kent Soils of Kent by S.J. Fordham and R.D. Green 1:250,000 coloured soil map 1:250,000 outline land use capability map 1:250,000 outline map of ease of cultivation classes 1:250,000 outline map of winter rain acceptance potential 1:250,000 outline map of types of soil water regime Soils in Kent I (Ashford) by R.D. Green and S.J. Fordham 1:25,000 outline soil map 1:25,000 outline land use capability map Soils in Kent II (Deal) by S.J. Fordham and R.D. Green 1:25,000 outline soil map 1:25,000 outline land use capability map 1:25,000 outline land use capability map Soils in Kent III (Rainham) by S.J. Fordham and R.D. Green 1:25,000 outline soil map (Romney Marsh) Soils in Kent IV (Paddock Wood) by J. Hazelden and R.D. Green 1:25,000 outline soil map Lancashire 1:250,000 Lancashire soil association map, 1972 county	R14 TR04 " R15 TR35 " parts TQ91, 92, 93, TR01, 02, 03 and 13 R37 TQ86 "	£37 £33	£12 £12 £12 £12 £12 £12 £12 £12 £12 £12

	M12	£40	
J. Folland 1:63,360 coloured soil map (Southport) 7	74		£18
1:63,360 coloured soil map (Formby)	33		£18
	M25	£40	
and J.W. Lea	100		040
1.30 000 coloured soil map	108		£18
::00,000	66		£18
Leicestershire	M17	£40	
	142	240	£18
1:63,360 coloured and use capability map	· ·-		£18
Lincolnshire			
	₹22	£43	
and F.W. Heaven			
1.20,000 oddine 3011 map	TF16		£12
1:25,000 outline land use capability map	4		£12 £12
1:25,000 outline soil drainage map		227	212
· · · · · · · · · · · · · · · · · ·	R51 TF04	£35	£18
1:25,000 coloured soil map 1:25,000 coloured land use capability map	1 FU4		£18
· · · · · · · · · · · · · · · · · · ·	Book / map	Book	Map sold
	reference	with	separately
		map(s)	,
\ \ \ \ \ \ \ \ \ \ \ \ \ \ \ \ \ \ \ \	R55	£39	
	TF28		£18 £18
1:25,000 coloured land use capability map	200	000	£10
	R88 TF45	£26	£18
1120,000 00104104 0011 11145	R100	£20	210
	TF39	220	£12
1.20,000 oddino odi map	R102	£20	
1:25,000 outline soil map	SK99		£12
	R103	£20	
1.20,000 Gain G Gon May	TF36		£12
	M27	£40	040
1100 000 coloured con map	131		£18
Merseyside	M05	C40	
Soils of the Liverpool District by G.R. Beard, T.R.E. Thompson and J.W. Lea	M25	£40	
	108		£18
Norfolk			
	M21	£40	
1:63,360 coloured soil map	173		£18
Breckland Forest Soils by W.M. Corbett S	SS7	£39	
1:25,000 outline soil map (Swaffham)			£12
1:25,000 outline soil map (Brandon)			£12 £12
1.25,000 outline soil map (Thetiord)		COO	~ I C
· · · · · · · · · · · · · · · · · ·	R21	£33	
W. Tatler 1:25,000 outline soil map	TG13/14		£12
1:25,000 outline soil map	4		£12
	R41	£33	
\ \ \ \ \ \ \ \ \ \ \ \ \ \ \ \ \ \ \ \	TG31		£12
1:25,000 land use capability map			£12

Only in North Helly // Louis start W.M. On the sta	Deo	COC	
Soils in Norfolk IV (Harleston) by W.M. Corbett	R60	£36	040
1:25,000 coloured soil map	TM28		£18
1:25,000 land use capability map			£18
Soils in Norfolk V (Attlebridge) by D.J. Eldridge	R64	£35	
1:25,000 coloured soil map	TG11		£18
1:25,000 land use capability map	ii .		£18
Soils in Norfolk VI (Caston) by C.A.H. Hodge and D.J. Eldridge	R104	£20	
1:25,000 outline soil map	TL99	220	£12
·		000	212
Soils in Norfolk VII (Helhoughton) by W.M. Corbett	R106	£20	040
1:25,000 outline soil map	TF82		£12
Soils in Norfolk VIII (Halvergate) by J. Hazelden	R115	£29	
1:25,000 outline soil map	TG40		£12
1:50 000 outline map, Electrical Conductivity and Dispersion	"		£12
Ratio in Halvergate Marshes, Norfolk			
1:100 000 coloured map, Soils of Norfolk: flat copies, shop-soiled			£13
folded map			£18
	TMAO		
1:25,000 outline soil map (Beccles North)	TM49		£12
1:25,000 outline land use capability map	u		£12
1:25,000 outline soil drainage map			£12
Northamptonshire			
Soils in Northamptonshire I (Long Buckby) by M.J. Reeve	R54	£35	
1:25,000 coloured soil map	SP66		£18
1:25,000 coloured land use capability map	ű		£18
Northumberland	1400	0.40	
Soils of the Hexham District by R.A. Jarvis	M23	£40	040
1:63,360 coloured soil map	19		£18
	Book / map	Book	Map sold
Northumberland (continued)	reference	with	separately
		map(s)	
		map(s)	
Northumberland Hill Farming Project Area by D.M. Carroll and	SS12	£29	
Northumberland Hill Farming Project Area by D.M. Carroll and V.C. Bendelow	SS12		
V.C. Bendelow	SS12		£18
V.C. Bendelow 1:100 000 coloured map, Northumberland Hill Farming Project	SS12		£18
V.C. Bendelow 1:100 000 coloured map, Northumberland Hill Farming Project Area	SS12		£18 £13
V.C. Bendelow 1:100 000 coloured map, Northumberland Hill Farming Project Area 1:100 000 outline land use capability map		£29	
V.C. Bendelow 1:100 000 coloured map, Northumberland Hill Farming Project Area 1:100 000 outline land use capability map Soils of Northumberland I (Stamfordham) by H. George	R53		£13
V.C. Bendelow 1:100 000 coloured map, Northumberland Hill Farming Project Area 1:100 000 outline land use capability map Soils of Northumberland I (Stamfordham) by H. George 1:25,000 coloured soil map		£29	£13
V.C. Bendelow 1:100 000 coloured map, Northumberland Hill Farming Project Area 1:100 000 outline land use capability map Soils of Northumberland I (Stamfordham) by H. George 1:25,000 coloured soil map 1:25,000 coloured land use capability map	R53 NZ07	£29	£13
V.C. Bendelow 1:100 000 coloured map, Northumberland Hill Farming Project Area 1:100 000 outline land use capability map Soils of Northumberland I (Stamfordham) by H. George 1:25,000 coloured soil map	R53 NZ07 "	£29	£13 £18 £18
V.C. Bendelow 1:100 000 coloured map, Northumberland Hill Farming Project Area 1:100 000 outline land use capability map Soils of Northumberland I (Stamfordham) by H. George 1:25,000 coloured soil map 1:25,000 coloured land use capability map	R53 NZ07	£29	£13
V.C. Bendelow 1:100 000 coloured map, Northumberland Hill Farming Project Area 1:100 000 outline land use capability map Soils of Northumberland I (Stamfordham) by H. George 1:25,000 coloured soil map 1:25,000 coloured land use capability map Soils of the Alnwick and Rothbury District by R.W. Payton 1:50 000 coloured soil map	R53 NZ07 "	£29	£13 £18 £18
V.C. Bendelow 1:100 000 coloured map, Northumberland Hill Farming Project Area 1:100 000 outline land use capability map Soils of Northumberland I (Stamfordham) by H. George 1:25,000 coloured soil map 1:25,000 coloured land use capability map Soils of the Alnwick and Rothbury District by R.W. Payton 1:50 000 coloured soil map Nottinghamshire	R53 NZ07 " M28 81	£35 £40	£13 £18 £18
V.C. Bendelow 1:100 000 coloured map, Northumberland Hill Farming Project Area 1:100 000 outline land use capability map Soils of Northumberland I (Stamfordham) by H. George 1:25,000 coloured soil map 1:25,000 coloured land use capability map Soils of the Alnwick and Rothbury District by R.W. Payton 1:50 000 coloured soil map Nottinghamshire Soils and Land Use of the District North of Derby by E.M. Bridges	R53 NZ07 " M28 81	£29	£13 £18 £18 £18
V.C. Bendelow 1:100 000 coloured map, Northumberland Hill Farming Project Area 1:100 000 outline land use capability map Soils of Northumberland I (Stamfordham) by H. George 1:25,000 coloured soil map 1:25,000 coloured land use capability map Soils of the Alnwick and Rothbury District by R.W. Payton 1:50 000 coloured soil map Nottinghamshire Soils and Land Use of the District North of Derby by E.M. Bridges 1:63,360 coloured soil map (Derby)	R53 NZ07 " M28 81 M9 125	£35 £40	£13 £18 £18
V.C. Bendelow 1:100 000 coloured map, Northumberland Hill Farming Project Area 1:100 000 outline land use capability map Soils of Northumberland I (Stamfordham) by H. George 1:25,000 coloured soil map 1:25,000 coloured land use capability map Soils of the Alnwick and Rothbury District by R.W. Payton 1:50 000 coloured soil map Nottinghamshire Soils and Land Use of the District North of Derby by E.M. Bridges 1:63,360 coloured soil map (Derby) Soils of the Melton Mowbray District by A.J. Thomasson	R53 NZ07 " M28 81 M9 125 M17	£35 £40	£13 £18 £18 £18
V.C. Bendelow 1:100 000 coloured map, Northumberland Hill Farming Project Area 1:100 000 outline land use capability map Soils of Northumberland I (Stamfordham) by H. George 1:25,000 coloured soil map 1:25,000 coloured land use capability map Soils of the Alnwick and Rothbury District by R.W. Payton 1:50 000 coloured soil map Nottinghamshire Soils and Land Use of the District North of Derby by E.M. Bridges 1:63,360 coloured soil map (Derby) Soils of the Melton Mowbray District by A.J. Thomasson 1:63,360 coloured soil map	R53 NZ07 " M28 81 M9 125	£35 £40	£13 £18 £18 £18 £18
V.C. Bendelow 1:100 000 coloured map, Northumberland Hill Farming Project Area 1:100 000 outline land use capability map Soils of Northumberland I (Stamfordham) by H. George 1:25,000 coloured soil map 1:25,000 coloured land use capability map Soils of the Alnwick and Rothbury District by R.W. Payton 1:50 000 coloured soil map Nottinghamshire Soils and Land Use of the District North of Derby by E.M. Bridges 1:63,360 coloured soil map 1:63,360 coloured soil map 1:63,360 coloured land use capability map	R53 NZ07 " M28 81 M9 125 M17 142	£35 £40 £40	£13 £18 £18 £18
V.C. Bendelow 1:100 000 coloured map, Northumberland Hill Farming Project Area 1:100 000 outline land use capability map Soils of Northumberland I (Stamfordham) by H. George 1:25,000 coloured soil map 1:25,000 coloured land use capability map Soils of the Alnwick and Rothbury District by R.W. Payton 1:50 000 coloured soil map Nottinghamshire Soils and Land Use of the District North of Derby by E.M. Bridges 1:63,360 coloured soil map (Derby) Soils of the Melton Mowbray District by A.J. Thomasson 1:63,360 coloured soil map 1:63,360 coloured land use capability map Soils in Nottinghamshire I (Ollerton) by J.D. Robson and H.	R53 NZ07 " M28 81 M9 125 M17 142	£35 £40	£13 £18 £18 £18 £18
V.C. Bendelow 1:100 000 coloured map, Northumberland Hill Farming Project Area 1:100 000 outline land use capability map Soils of Northumberland I (Stamfordham) by H. George 1:25,000 coloured soil map 1:25,000 coloured land use capability map Soils of the Alnwick and Rothbury District by R.W. Payton 1:50 000 coloured soil map Nottinghamshire Soils and Land Use of the District North of Derby by E.M. Bridges 1:63,360 coloured soil map (Derby) Soils of the Melton Mowbray District by A.J. Thomasson 1:63,360 coloured soil map 1:63,360 coloured land use capability map	R53 NZ07 " M28 81 M9 125 M17 142	£35 £40 £40	£13 £18 £18 £18 £18
V.C. Bendelow 1:100 000 coloured map, Northumberland Hill Farming Project Area 1:100 000 outline land use capability map Soils of Northumberland I (Stamfordham) by H. George 1:25,000 coloured soil map 1:25,000 coloured land use capability map Soils of the Alnwick and Rothbury District by R.W. Payton 1:50 000 coloured soil map Nottinghamshire Soils and Land Use of the District North of Derby by E.M. Bridges 1:63,360 coloured soil map (Derby) Soils of the Melton Mowbray District by A.J. Thomasson 1:63,360 coloured soil map 1:63,360 coloured land use capability map Soils in Nottinghamshire I (Ollerton) by J.D. Robson and H. George	R53 NZ07 " M28 81 M9 125 M17 142	£35 £40 £40	£13 £18 £18 £18 £18
V.C. Bendelow 1:100 000 coloured map, Northumberland Hill Farming Project Area 1:100 000 outline land use capability map Soils of Northumberland I (Stamfordham) by H. George 1:25,000 coloured soil map 1:25,000 coloured land use capability map Soils of the Alnwick and Rothbury District by R.W. Payton 1:50 000 coloured soil map Nottinghamshire Soils and Land Use of the District North of Derby by E.M. Bridges 1:63,360 coloured soil map (Derby) Soils of the Melton Mowbray District by A.J. Thomasson 1:63,360 coloured soil map 1:63,360 coloured land use capability map Soils in Nottinghamshire I (Ollerton) by J.D. Robson and H. George 1:25,000 outline soil map	R53 NZ07 " M28 81 M9 125 M17 142	£35 £40 £40	£13 £18 £18 £18 £18
V.C. Bendelow 1:100 000 coloured map, Northumberland Hill Farming Project Area 1:100 000 outline land use capability map Soils of Northumberland I (Stamfordham) by H. George 1:25,000 coloured soil map 1:25,000 coloured land use capability map Soils of the Alnwick and Rothbury District by R.W. Payton 1:50 000 coloured soil map Nottinghamshire Soils and Land Use of the District North of Derby by E.M. Bridges 1:63,360 coloured soil map (Derby) Soils of the Melton Mowbray District by A.J. Thomasson 1:63,360 coloured soil map 1:63,360 coloured land use capability map Soils in Nottinghamshire I (Ollerton) by J.D. Robson and H. George 1:25,000 outline soil map Soils in Nottinghamshire II (Newark-on-Trent) by P.A. Johnson	R53 NZ07 " M28 81 M9 125 M17 142 " R8 SK66	£35 £40 £40 £40	£13 £18 £18 £18 £18
V.C. Bendelow 1:100 000 coloured map, Northumberland Hill Farming Project Area 1:100 000 outline land use capability map Soils of Northumberland I (Stamfordham) by H. George 1:25,000 coloured soil map 1:25,000 coloured land use capability map Soils of the Alnwick and Rothbury District by R.W. Payton 1:50 000 coloured soil map Nottinghamshire Soils and Land Use of the District North of Derby by E.M. Bridges 1:63,360 coloured soil map (Derby) Soils of the Melton Mowbray District by A.J. Thomasson 1:63,360 coloured soil map 1:63,360 coloured land use capability map Soils in Nottinghamshire I (Ollerton) by J.D. Robson and H. George 1:25,000 outline soil map Soils in Nottinghamshire II (Newark-on-Trent) by P.A. Johnson 1:25,000 outline soil map	R53 NZ07 " M28 81 M9 125 M17 142	£35 £40 £40 £40	£13 £18 £18 £18 £18 £18 £12 £12
V.C. Bendelow 1:100 000 coloured map, Northumberland Hill Farming Project Area 1:100 000 outline land use capability map Soils of Northumberland I (Stamfordham) by H. George 1:25,000 coloured soil map 1:25,000 coloured land use capability map Soils of the Alnwick and Rothbury District by R.W. Payton 1:50 000 coloured soil map Nottinghamshire Soils and Land Use of the District North of Derby by E.M. Bridges 1:63,360 coloured soil map (Derby) Soils of the Melton Mowbray District by A.J. Thomasson 1:63,360 coloured soil map 1:63,360 coloured land use capability map Soils in Nottinghamshire I (Ollerton) by J.D. Robson and H. George 1:25,000 outline soil map Soils in Nottinghamshire II (Newark-on-Trent) by P.A. Johnson 1:25,000 outline soil map 1:25,000 outline land use capability map	R53 NZ07 " M28 81 M9 125 M17 142 " R8 SK66	£29 £35 £40 £40 £40 £24	£13 £18 £18 £18 £18 £18 £12
V.C. Bendelow 1:100 000 coloured map, Northumberland Hill Farming Project Area 1:100 000 outline land use capability map Soils of Northumberland I (Stamfordham) by H. George 1:25,000 coloured soil map 1:25,000 coloured land use capability map Soils of the Alnwick and Rothbury District by R.W. Payton 1:50 000 coloured soil map Nottinghamshire Soils and Land Use of the District North of Derby by E.M. Bridges 1:63,360 coloured soil map (Derby) Soils of the Melton Mowbray District by A.J. Thomasson 1:63,360 coloured soil map 1:63,360 coloured land use capability map Soils in Nottinghamshire I (Ollerton) by J.D. Robson and H. George 1:25,000 outline soil map Soils in Nottinghamshire II (Newark-on-Trent) by P.A. Johnson 1:25,000 outline soil map Soils in Nottinghamshire III (Worksop) by M.J. Reeve	R53 NZ07 " M28 81 M9 125 M17 142 " R8 SK66	£35 £40 £40 £40	£13 £18 £18 £18 £18 £18 £12 £12
V.C. Bendelow 1:100 000 coloured map, Northumberland Hill Farming Project Area 1:100 000 outline land use capability map Soils of Northumberland I (Stamfordham) by H. George 1:25,000 coloured soil map 1:25,000 coloured land use capability map Soils of the Alnwick and Rothbury District by R.W. Payton 1:50 000 coloured soil map Nottinghamshire Soils and Land Use of the District North of Derby by E.M. Bridges 1:63,360 coloured soil map (Derby) Soils of the Melton Mowbray District by A.J. Thomasson 1:63,360 coloured soil map 1:63,360 coloured land use capability map Soils in Nottinghamshire I (Ollerton) by J.D. Robson and H. George 1:25,000 outline soil map Soils in Nottinghamshire II (Newark-on-Trent) by P.A. Johnson 1:25,000 outline soil map Soils in Nottinghamshire III (Worksop) by M.J. Reeve 1:25,000 outline soil map	R53 NZ07 " M28 81 M9 125 M17 142 " R8 SK66 R26 SK85 " R33 SK57	£35 £40 £40 £40 £24 £29	£13 £18 £18 £18 £18 £18 £12 £12
V.C. Bendelow 1:100 000 coloured map, Northumberland Hill Farming Project Area 1:100 000 outline land use capability map Soils of Northumberland I (Stamfordham) by H. George 1:25,000 coloured soil map 1:25,000 coloured land use capability map Soils of the Alnwick and Rothbury District by R.W. Payton 1:50 000 coloured soil map Nottinghamshire Soils and Land Use of the District North of Derby by E.M. Bridges 1:63,360 coloured soil map (Derby) Soils of the Melton Mowbray District by A.J. Thomasson 1:63,360 coloured soil map 1:63,360 coloured land use capability map Soils in Nottinghamshire I (Ollerton) by J.D. Robson and H. George 1:25,000 outline soil map Soils in Nottinghamshire II (Newark-on-Trent) by P.A. Johnson 1:25,000 outline soil map Soils in Nottinghamshire III (Worksop) by M.J. Reeve 1:25,000 outline soil map Soils in Nottinghamshire IV (Gringley on the Hill) by M.J. Reeve	R53 NZ07 " M28 81 M9 125 M17 142 " R8 SK66	£29 £35 £40 £40 £40 £24	£13 £18 £18 £18 £18 £18 £12 £12
V.C. Bendelow 1:100 000 coloured map, Northumberland Hill Farming Project Area 1:100 000 outline land use capability map Soils of Northumberland I (Stamfordham) by H. George 1:25,000 coloured soil map 1:25,000 coloured land use capability map Soils of the Alnwick and Rothbury District by R.W. Payton 1:50 000 coloured soil map Nottinghamshire Soils and Land Use of the District North of Derby by E.M. Bridges 1:63,360 coloured soil map (Derby) Soils of the Melton Mowbray District by A.J. Thomasson 1:63,360 coloured soil map 1:63,360 coloured land use capability map Soils in Nottinghamshire I (Ollerton) by J.D. Robson and H. George 1:25,000 outline soil map Soils in Nottinghamshire II (Newark-on-Trent) by P.A. Johnson 1:25,000 outline soil map Soils in Nottinghamshire III (Worksop) by M.J. Reeve 1:25,000 outline soil map Soils in Nottinghamshire IV (Gringley on the Hill) by M.J. Reeve and A.J. Thomasson	R53 NZ07 " M28 81 M9 125 M17 142 " R8 SK66 R26 SK85 " R33 SK57	£35 £40 £40 £40 £24 £29	£13 £18 £18 £18 £18 £18 £12 £12 £12
V.C. Bendelow 1:100 000 coloured map, Northumberland Hill Farming Project Area 1:100 000 outline land use capability map Soils of Northumberland I (Stamfordham) by H. George 1:25,000 coloured soil map 1:25,000 coloured land use capability map Soils of the Alnwick and Rothbury District by R.W. Payton 1:50 000 coloured soil map Nottinghamshire Soils and Land Use of the District North of Derby by E.M. Bridges 1:63,360 coloured soil map (Derby) Soils of the Melton Mowbray District by A.J. Thomasson 1:63,360 coloured soil map 1:63,360 coloured land use capability map Soils in Nottinghamshire I (Ollerton) by J.D. Robson and H. George 1:25,000 outline soil map Soils in Nottinghamshire II (Newark-on-Trent) by P.A. Johnson 1:25,000 outline soil map Soils in Nottinghamshire III (Worksop) by M.J. Reeve 1:25,000 outline soil map Soils in Nottinghamshire IV (Gringley on the Hill) by M.J. Reeve	R53 NZ07 " M28 81 M9 125 M17 142 " R8 SK66 R26 SK85 " R33 SK57	£35 £40 £40 £40 £24 £29	£13 £18 £18 £18 £18 £18 £12 £12 £12 £12 £12
V.C. Bendelow 1:100 000 coloured map, Northumberland Hill Farming Project Area 1:100 000 outline land use capability map Soils of Northumberland I (Stamfordham) by H. George 1:25,000 coloured soil map 1:25,000 coloured land use capability map Soils of the Alnwick and Rothbury District by R.W. Payton 1:50 000 coloured soil map Nottinghamshire Soils and Land Use of the District North of Derby by E.M. Bridges 1:63,360 coloured soil map (Derby) Soils of the Melton Mowbray District by A.J. Thomasson 1:63,360 coloured soil map 1:63,360 coloured land use capability map Soils in Nottinghamshire I (Ollerton) by J.D. Robson and H. George 1:25,000 outline soil map Soils in Nottinghamshire II (Newark-on-Trent) by P.A. Johnson 1:25,000 outline soil map Soils in Nottinghamshire III (Worksop) by M.J. Reeve 1:25,000 outline soil map Soils in Nottinghamshire IV (Gringley on the Hill) by M.J. Reeve and A.J. Thomasson	R53 NZ07 " M28 81 M9 125 M17 142 " R8 SK66 R26 SK85 " R33 SK57	£35 £40 £40 £40 £24 £29	£13 £18 £18 £18 £18 £18 £12 £12 £12

Soils of the Reading District by R.A. Jarvis 288 248 218 280 288 280 288 280 288 280 288 280 288 280	Oxfordshire			
1-63,360 coloured soil map 268		M13	£40	
Soils of the Wantage and Abingdon District by M.G. Jarvis		268		£18
1.63,360 coloured soil map	Soils of the Wantage and Abingdon District by M.G. Jarvis	M20	£40	
1-63,360 coloured land use capability map Soils in Oxfordshire I (Witney South) by M.G. Jarvis and J. Hazelden 1-25,000 coloured soil map Soils in Oxfordshire II (Tiddington) by J. Hazelden 1-25,000 coloured soil map Soils in Oxfordshire II (Tiddington) by J. Hazelden 1-25,000 coloured soil map Soils in Oxfordshire II (Tiddington) by J. Hazelden 1-25,000 coloured soil map Soils in Powys II (Caersws) by J.W. Lea Soils in Powys II (Caersws) by J.W. Lea Soils in Powys II (Arddleen) by T.R.E. Thompson 1-25,000 cultine soil map Soils in Powys II (Abbeycwmhir) by R. Hartnup Soils in Powys II (Abbeycwmhir) by R. Hartnup 1-25,000 outline soil map Soils in Powys II (Abbeycwmhir) by R. Hartnup 1-25,000 outline soil map Soils of the Wem District of Shropshire by E. Crompton and D.A. Sonsond 1-83,360 coloured soil map Soils of the Church Stretton District of Shropshire by D. Mackney and C.P. Burnham 1-63,360 coloured soil map Soils of the Church Stretton District of Shropshire by D. Mackney and C.P. Burnham 1-63,360 coloured soil map Soils of the Ludlow District by J.M. Hodgson 1-83,360 coloured soil map Soils of the Ludlow District by J.M. Hodgson 1-83,360 coloured soil map Soils of the Claurch Stretton District of Shropshire Soils of the Glastonbury District by J.M. Hollis 1-25,000 coloured soil map 1-25,0	1:63,360 coloured soil map	253		
Soils in Oxfordshire (Witney South) by M.G. Jarvis and J. R77 E30 E18		"		£18
Hazelden		R77	£30	
Soils in Oxfordshire II (Tiddington) by J. Hazelden SP60 £22 £18				
Soils in Oxfordshire II (Tiddington) by J. Hazelden R98 SP60 £18	1:25,000 coloured soil map	SP30		£18
1:25,000 coloured soil map			£22	
Suz8, 29, 38 and 39 £18		SP60		£18
Soils in Powys (Caersws) by J.W. Lea R28 S009 £12	1:25,000 coloured soil map (Faringdon)	parts		
Powys Caersws by J.W. Lea Scolls in Powys (Arddleen) by T.R.E. Thompson S.009 S.12 S.000 S.12 S.000 S.12 S.000 S.000 S.12 S.000	· ` ` ,			
Soils in Powys I (Caersws) by J.W. Lea R28 S009 R24 R25,000 outline soil map R75 R30 R75 R30 R321 R30 R3		and 39		£18
1:25,000 outline soil map SO09 £12	•		22.1	
Soils in Powys II (Arddleen) by T.R.E. Thompson			£24	040
1:25,000 coloured soil map				£12
Soils in Powys III (Abbeycwmhir) by R. Hartnup	, , ,		£30	040
1:25,000 outline soil map			000	£18
Soils in Powys IV (Newtown) by R. Hartnup 1:25,000 outline soil map Soils of the Wem District of Shropshire by E. Crompton and D.A. Osmond 1:38 Soils of the Wem District of Shropshire by D. Mackney 1:38 Soils of the Church Stretton District of Shropshire by D. Mackney 1:63,360 coloured soil map 1:63,360 outline land use capability map Soils of the Ludlow District by J.M. Hodgson 1:63,360 coloured soil map 1:63,360 coloured soil map 1:63,360 coloured soil map 1:63,360 coloured soil map 1:25,000 coloured soil map 2:26 Soils of the Mendip District of Somerset by B.W. Avery 2:28 2:29 2:20 2:20 2:20 2:20 2:20 2:20 2:20			£20	040
1:25,000 outline soil map				£12
Shropshire Soils of the Wem District of Shropshire by E. Crompton and D.A. Osmond 1:63,360 coloured soil map Soils of the Church Stretton District of Shropshire by D. Mackney and C.P. Burnham 1:63,360 coloured soil map 1:66 Shropshire (continued) Shropshire (continued) Shropshire (continued) Shropshire (continued) Soils of the Ludlow District by J.M. Hodgson 1:63,360 coloured soil map Soils in Salop I (Claverley) by J.M. Hollis 1:25,000 coloured soil map 1:25,000 coloured soil map, Shropshire Soils of the Glastonbury District of Somerset by B.W. Avery 1:63,360 coloured soil map 1:63,360 coloured soil map 1:250,000 coloured soil map 296 £18 £18 £18 £18 £18 £18 £18 £1			£20	040
Soils of the Wem District of Shropshire by E. Crompton and D.A. Osmond 1:63,360 coloured soil map Soils of the Church Stretton District of Shropshire by D. Mackney and C.P. Burnham 1:63,360 coloured soil map 1:63,360 coloured soil map 1:63,360 outline land use capability map Soils of the Ludlow District by J.M. Hodgson 1:63,360 coloured soil map 1:63,360 coloured soil map Soils in Salop I (Claverley) by J.M. Hollis 1:25,000 coloured soil map 1:250,000 coloured soil map 1:250,000 coloured soil map, Shropshire Soils of the Glastonbury District of Somerset by B.W. Avery 1:63,360 coloured soil map Soils of the Mendip District of Somerset by D.C. Findlay 1:63,360 coloured soil map (Weston-super-Mare) 1:63,360 coloured soil map (Weston-super-Mare) 1:63,360 coloured soil map (Weston-super-Mare) 1:63,360 coloured soil map 1:25,000 outline soil map 1:25,000 outline soil map 1:25,000 outline soil map 1:250,000 outline soil map 1:250,0	•	SO19		£12
Description Cosmond 1:63,360 coloured soil map Soils of the Church Stretton District of Shropshire by D. Mackney and C.P. Burnham 1:63,360 coloured soil map 1:63,360 outline land use capability map 1:66				
Soils of the Church Stretton District of Shropshire by D. Mackney and C.P. Burnham 1:63,360 coloured soil map 1:63,360 coloured soil map 1:63,360 outline land use capability map Shropshire (continued) Shropshire (continued) Shropshire (continued) Soils of the Ludlow District by J.M. Hodgson 1:63,360 coloured soil map Soils in Salop I (Claverley) by J.M. Hollis 1:25,000 coloured soil map 1:25,000 coloured soil map, Shropshire Somerset Soils of the Glastonbury District of Somerset by B.W. Avery 1:63,360 coloured soil map 1:63,360 coloured soil map Soils of the Glastonbury District of Somerset by B.W. Avery 1:63,360 coloured soil map 1:63,360 coloured soil map Soils of the Mendip District of Somerset by D.C. Findlay 1:63,360 coloured soil map (Weston-super-Mare) 1:63,360 coloured soil map (Weston-super-Mare) 1:25,000 outline soil map 1:25,000 outline soil map, Exmoor Forest Soils in Staffordshire I (Onecote) by J.M. Hollis Soils in Staffordshire I (Onecote) by J.M. Hollis	· · · ·		£40	
Soils of the Church Stretton District of Shropshire by D. Mackney and C.P. Burnham 1:63,360 coloured soil map 1:63,360 outline land use capability map Shropshire (continued) Soils of the Ludlow District by J.M. Hodgson 1:63,360 coloured soil map 1:25,000 coloured soil map 1:25,000 coloured soil map 1:25,000 coloured soil map 1:250,000 coloured soil map, Shropshire Soils of the Glastonbury District of Somerset by B.W. Avery 1:63,360 coloured soil map 296 Soils of the Mendip District of Somerset by D.C. Findlay 1:63,360 coloured soil map (Weston-super-Mare) 1:63,360 coloured soil map Soils of the Mendip District of Somerset by D.C. Findlay 1:63,360 coloured soil map (Weston-super-Mare) 1:63,360 coloured soil map 1:640 296 280 280 280 280 2818 212 212 212 250,000 outline soil map 296 218 219 219 210 210 210 210 210 210 210 210 210 210		138		£18
and C.P. Burnham 1:63,360 coloured soil map 1:63,360 coloured soil map 1:63,360 outline land use capability map Shropshire (continued) Shropshire (continued) Soils of the Ludlow District by J.M. Hodgson 1:63,360 coloured soil map 181 Soils in Salop I (Claverley) by J.M. Hollis 1:25,000 coloured soil map 1:25,000 coloured soil map 1:250,000 coloured soil map, Shropshire Somerset Soils of the Glastonbury District of Somerset by B.W. Avery 1:63,360 coloured soil map Soils of the Mendip District of Somerset by D.C. Findlay 1:63,360 coloured soil map (Weston-super-Mare) 1:63,360 coloured soil map (Weston-super-Mare) 1:63,360 coloured soil map (Wells) Soils in Somerset I (Yeovil) by G.J.N. Colbourne and S.J. Staines 1:25,000 outline soil map 1:25,000 outline soil map, Thickness of Peat in the Somerset Moors 1:25,000 outline soil map, Exmoor Forest Soils in Staffordshire Soils in Staffordshire I (Onecote) by J.M. Hollis R29 £24				
1:63,360 coloured soil map 1:63,360 outline land use capability map Shropshire (continued) Soils of the Ludlow District by J.M. Hodgson 1:63,360 coloured soil map Soils in Salop I (Claverley) by J.M. Hollis 1:25,000 coloured soil map 1:250,000 coloured soil map Soils of the Glastonbury District of Somerset by B.W. Avery 1:63,360 coloured soil map Soils of the Mendip District of Somerset by D.C. Findlay 1:63,360 coloured soil map Soils of the Mendip District of Somerset by D.C. Findlay 1:63,360 coloured soil map (Weston-super-Mare) 1:63,360 coloured soil map (Wells) Soils in Somerset I (Yeovii) by G.J.N. Colbourne and S.J. Staines 1:25,000 outline soil map Soils on the Mendip District of Somerset by B.W. Avery 1:63,360 coloured soil map (Wells) Soils in Somerset I (Yeovii) by G.J.N. Colbourne and S.J. Staines 1:25,000 outline soil map Soils in Somerset I (Yeovii) by G.J.N. Colbourne and S.J. Staines 1:25,000 outline soil map Soils in Staffordshire Soils in Staffordshire I (Onecote) by J.M. Hollis		M10	£40	
Shropshire (continued) Shropshire (continued) Soils of the Ludlow District by J.M. Hodgson 1:63,360 coloured soil map Soils in Salop I (Claverley) by J.M. Hollis 1:25,000 coloured soil map 1:25,000 coloured soil map, Shropshire Somerset Soils of the Glastonbury District of Somerset by B.W. Avery 1:63,360 coloured soil map Soils of the Mendip District of Somerset by D.C. Findlay 1:63,360 coloured soil map (Weston-super-Mare) 1:63,360 coloured soil map (Weston-super and S.J. Staines 1:25,000 outline soil map 1:25,000 coloured map, Thickness of Peat in the Somerset Moors 1:25,000 outline soil map, Exmoor Forest Soils in Staffordshire Soils in Staffordshire I (Onecote) by J.M. Hollis R29 £12 Book map reference with map psook map fererence with map sold separately separately map sold separately sepa		166		C40
Shropshire (continued) Soils of the Ludlow District by J.M. Hodgson 1:63,360 coloured soil map 181 Soils in Salop I (Claverley) by J.M. Hollis 1:25,000 coloured soil map 1:250,000 coloured soil map 1:250,000 coloured soil map 1:250,000 coloured soil map, Shropshire Somerset Soils of the Glastonbury District of Somerset by B.W. Avery 1:63,360 coloured soil map Soils of the Mendip District of Somerset by D.C. Findlay 1:63,360 coloured soil map (Weston-super-Mare) 1:63,360 coloured soil map (Weston-super-Mare) 1:25,000 outline soil map Soils in Somerset I (Yeovii) by G.J.N. Colbourne and S.J. Staines 1:25,000 outline soil map 1:25,000 outline soil map, Exmoor Forest Soils in Staffordshire Soils in Staffordshire I (Onecote) by J.M. Hollis R29 £24 Map sold separately with map(s) £40 £40 £41 £40 £40 £40 £40 £40 £41 £40 £40 £41 £40 £41 £40 £41 £41 £41 £41 £41 £41 £41 £41 £41 £41		100		
Shropshire (continued) Soils of the Ludlow District by J.M. Hodgson 1:63,360 coloured soil map Soils in Salop I (Claverley) by J.M. Hollis 1:25,000 coloured land use capability map 1:25,000 coloured soil map, Shropshire Somerset Soils of the Glastonbury District of Somerset by B.W. Avery 1:63,360 coloured soil map Soils of the Mendip District of Somerset by D.C. Findlay 1:63,360 coloured soil map (Weston-super-Mare) 1:63,360 coloured soil map (Weston-super-Mare) 1:63,360 coloured soil map (Wells) Soils in Somerset I (Yeovil) by G.J.N. Colbourne and S.J. Staines 1:25,000 outline soil map 1:25,000 outline soil map, Exmoor Forest Staffordshire Soils in Staffordshire I (Onecote) by J.M. Hollis	1:63,360 outline land use capability map			
Soils of the Ludlow District by J.M. Hodgson 1:63,360 coloured soil map 181 Soils in Salop I (Claverley) by J.M. Hollis 1:25,000 coloured soil map 1:25,000 coloured soil map 1:250,000 coloured land use capability map 1:250,000 coloured soil map, Shropshire Somerset Soils of the Glastonbury District of Somerset by B.W. Avery 1:63,360 coloured soil map Soils of the Mendip District of Somerset by D.C. Findlay 1:63,360 coloured soil map (Weston-super-Mare) 1:63,360 coloured soil map (Wells) Soils in Somerset I (Yeovil) by G.J.N. Colbourne and S.J. Staines 1:25,000 outline soil map 1:25,000 coloured map, Thickness of Peat in the Somerset Moors 1:25,000 outline soil map, Exmoor Forest Soils in Staffordshire I (Onecote) by J.M. Hollis Soils in Staffordshire I (Onecote) by J.M. Hollis	Chronobiro (continued)			•
Soils of the Ludlow District by J.M. Hodgson 1:63,360 coloured soil map Soils in Salop I (Claverley) by J.M. Hollis 1:25,000 coloured soil map 1:25,000 coloured land use capability map 1:250,000 coloured soil map, Shropshire Somerset Soils of the Glastonbury District of Somerset by B.W. Avery 1:63,360 coloured soil map Soils of the Mendip District of Somerset by D.C. Findlay 1:63,360 coloured soil map (Weston-super-Mare) 1:63,360 coloured soil map (Wells) Soils in Somerset I (Yeovil) by G.J.N. Colbourne and S.J. Staines 1:25,000 outline soil map 1:50 000 coloured map, Thickness of Peat in the Somerset Moors Staffordshire Soils in Staffordshire I (Onecote) by J.M. Hollis	Smopshile (continued)	reference		separately
1:63,360 coloured soil map 181 £18 Soils in Salop I (Claverley) by J.M. Hollis R49 £39 1:25,000 coloured soil map £18 £18 1:250,000 coloured land use capability map £6 1:250,000 coloured soil map, Shropshire £6 Somerset M2 £40 Soils of the Glastonbury District of Somerset by B.W. Avery M2 £40 1:63,360 coloured soil map 296 £18 Soils of the Mendip District of Somerset by D.C. Findlay M7 £40 1:63,360 coloured soil map (Weston-super-Mare) 279 £18 1:63,360 coloured soil map (Wells) 280 £18 Soils in Somerset I (Yeovil) by G.J.N. Colbourne and S.J. Staines R111 £24 1:25,000 outline soil map £18 T12 1:50 000 coloured map, Thickness of Peat in the Somerset Moors 182 and 193 £18 1:25,000 outline soil map, Exmoor Forest SS73, 74, 83 and 84 £12 Staffordshire Soils in Staffordshire I (Onecote) by J.M. Hollis R29 £24	Soils of the Ludlow District by LM. Hodgson	M19		
Soils in Salop I (Claverley) by J.M. Hollis 1:25,000 coloured soil map 1:25,000 coloured land use capability map 1:250,000 coloured soil map, Shropshire Somerset Soils of the Glastonbury District of Somerset by B.W. Avery 1:63,360 coloured soil map Soils of the Mendip District of Somerset by D.C. Findlay 1:63,360 coloured soil map (Weston-super-Mare) 1:63,360 coloured soil map (Wells) Soils in Somerset I (Yeovil) by G.J.N. Colbourne and S.J. Staines 1:25,000 outline soil map 1:25,000 outline soil map, Exmoor Forest Staffordshire Soils in Staffordshire I (Onecote) by J.M. Hollis			240	£18
1:25,000 coloured soil map 1:25,000 coloured land use capability map 1:250,000 coloured soil map, Shropshire Somerset Soils of the Glastonbury District of Somerset by B.W. Avery 1:63,360 coloured soil map Soils of the Mendip District of Somerset by D.C. Findlay 1:63,360 coloured soil map (Weston-super-Mare) 1:63,360 coloured soil map (Weston-super-Mare) 279 280 Soils in Somerset I (Yeovil) by G.J.N. Colbourne and S.J. Staines 1:25,000 outline soil map 1:50 000 coloured map, Thickness of Peat in the Somerset Moors 1:25,000 outline soil map, Exmoor Forest Staffordshire Soils in Staffordshire I (Onecote) by J.M. Hollis			£39	
1:25,000 coloured land use capability map 1:250,000 coloured soil map, Shropshire Somerset Soils of the Glastonbury District of Somerset by B.W. Avery 1:63,360 coloured soil map Soils of the Mendip District of Somerset by D.C. Findlay 1:63,360 coloured soil map (Weston-super-Mare) 1:63,360 coloured soil map (Weston-super-Mare) 1:63,360 coloured soil map (Wells) Soils in Somerset I (Yeovil) by G.J.N. Colbourne and S.J. Staines 1:25,000 outline soil map 1:50 000 coloured map, Thickness of Peat in the Somerset Moors 1:25,000 outline soil map, Exmoor Forest Staffordshire Soils in Staffordshire I (Onecote) by J.M. Hollis			200	£18
1:250,000 coloured soil map, Shropshire Somerset Soils of the Glastonbury District of Somerset by B.W. Avery 1:63,360 coloured soil map Soils of the Mendip District of Somerset by D.C. Findlay 1:63,360 coloured soil map (Weston-super-Mare) 1:63,360 coloured soil map (Wells) Soils in Somerset I (Yeovil) by G.J.N. Colbourne and S.J. Staines 1:25,000 outline soil map 1:25,000 coloured map, Thickness of Peat in the Somerset Moors 1:25,000 outline soil map, Exmoor Forest Staffordshire Soils in Staffordshire I (Onecote) by J.M. Hollis R26 £40 £40 £18 £18 £18 £18 £24 £11 £24 £12 £12 £12 £12 £13 £14 £15 £15 £15 £16 £17 £17 £18 £18 £18 £18 £18 £18		"		
Soils of the Glastonbury District of Somerset by B.W. Avery 1:63,360 coloured soil map 296 296 218 Soils of the Mendip District of Somerset by D.C. Findlay 1:63,360 coloured soil map (Weston-super-Mare) 1:63,360 coloured soil map (Wells) 279 280 280 280 280 Soils in Somerset I (Yeovil) by G.J.N. Colbourne and S.J. Staines 1:25,000 outline soil map 1:50 000 coloured map, Thickness of Peat in the Somerset Moors 1:25,000 outline soil map, Exmoor Forest 218 Staffordshire Soils in Staffordshire I (Onecote) by J.M. Hollis R29 £24				£6
Soils of the Glastonbury District of Somerset by B.W. Avery 1:63,360 coloured soil map Soils of the Mendip District of Somerset by D.C. Findlay 1:63,360 coloured soil map (Weston-super-Mare) 1:63,360 coloured soil map (Wells) Soils in Somerset I (Yeovil) by G.J.N. Colbourne and S.J. Staines 1:25,000 outline soil map 1:50 000 coloured map, Thickness of Peat in the Somerset Moors 1:25,000 outline soil map, Exmoor Forest Staffordshire Soils in Staffordshire I (Onecote) by J.M. Hollis R240 £18 £18 £111 £24 £12 £12 £18 £18 £18 £18 £18 £18				
1:63,360 coloured soil map Soils of the Mendip District of Somerset by D.C. Findlay 1:63,360 coloured soil map (Weston-super-Mare) 1:63,360 coloured soil map (Wells) Soils in Somerset I (Yeovil) by G.J.N. Colbourne and S.J. Staines 1:25,000 outline soil map 1:50 000 coloured map, Thickness of Peat in the Somerset Moors 1:25,000 outline soil map, Exmoor Forest Staffordshire Soils in Staffordshire I (Onecote) by J.M. Hollis Page 440 £18 £18 £18 £18 £19 £110 £111 £24 £12 £12 £12 £12 £13 £14 £150 £150 £17 £18 £18 £18 £18 £18 £18 £18		M2	£40	
Soils of the Mendip District of Somerset by D.C. Findlay 1:63,360 coloured soil map (Weston-super-Mare) 1:63,360 coloured soil map (Wells) Soils in Somerset I (Yeovil) by G.J.N. Colbourne and S.J. Staines 1:25,000 outline soil map 1:50 000 coloured map, Thickness of Peat in the Somerset Moors 1:25,000 outline soil map, Exmoor Forest Staffordshire Soils in Staffordshire I (Onecote) by J.M. Hollis R240 £18 £18 £18 £11 £24 ST41/ST51 £12 £18 £18 £19 £18 £18 £19 £18				£18
1:63,360 coloured soil map (Weston-super-Mare) 1:63,360 coloured soil map (Wells) Soils in Somerset I (Yeovil) by G.J.N. Colbourne and S.J. Staines 1:25,000 outline soil map 1:50 000 coloured map, Thickness of Peat in the Somerset Moors 1:25,000 outline soil map, Exmoor Forest 1:25,000 outline soil map, Exmoor Forest Staffordshire Soils in Staffordshire I (Onecote) by J.M. Hollis R29 £18 £18 £18 £18 £11 £24 £12 £12 £18 £18 £19 £18 £19 £18 £19 £18 £18 £19 £18 £18 £19 £18 £18 £19 £18 £18 £18 £18 £19 £18 £18 £18 £18 £18 £18 £18 £18 £18 £18			£40	
1:63,360 coloured soil map (Wells) Soils in Somerset I (Yeovil) by G.J.N. Colbourne and S.J. Staines 1:25,000 outline soil map 1:50 000 coloured map, Thickness of Peat in the Somerset Moors 1:25,000 outline soil map, Exmoor Forest 1:25,000 outline soil map, Exmoor Forest Staffordshire Soils in Staffordshire I (Onecote) by J.M. Hollis \$280				£18
Soils in Somerset I (Yeovil) by G.J.N. Colbourne and S.J. Staines 1:25,000 outline soil map 1:50 000 coloured map, Thickness of Peat in the Somerset Moors 1:25,000 outline soil map, Exmoor Forest 1:25,000 outline soil map, Exmoor Forest Staffordshire Soils in Staffordshire I (Onecote) by J.M. Hollis R111 ST41/ST51 £24 £12 £18 £18 £18 £19 £24 £12		280		£18
1:25,000 outline soil map 1:25,000 outline soil map 1:50 000 coloured map, Thickness of Peat in the Somerset Moors 1:25,000 outline soil map, Exmoor Forest 1:25,000 outline soil map, Exmoor Forest SS73, 74, 83 and 84 £12 Staffordshire Soils in Staffordshire I (Onecote) by J.M. Hollis R29 £24		R111	£24	
1:50 000 coloured map, Thickness of Peat in the Somerset Moors 1:25,000 outline soil map, Exmoor Forest 1:25,000 outline soil map, Exmoor Forest Staffordshire Soils in Staffordshire I (Onecote) by J.M. Hollis \$\pmathbb{\pmathb				£12
1:25,000 outline soil map, Exmoor Forest parts SS73, 74, 83 and 84 £12 Staffordshire Soils in Staffordshire I (Onecote) by J.M. Hollis R29 £24				£18
Staffordshire Soils in Staffordshire I (Onecote) by J.M. Hollis R29 £12				
83 and 84 £12 Staffordshire Soils in Staffordshire I (Onecote) by J.M. Hollis R29 £24	1:25,000 outline soil map. Exmoor Forest	paris		
Soils in Staffordshire I (Onecote) by J.M. Hollis R29 £24	1:25,000 outline soil map, Exmoor Forest	•		
	1:25,000 outline soil map, Exmoor Forest	SS73, 74,		£12
1:25,000 outline soil map SK05 £12		SS73, 74,		£12
	Staffordshire Soils in Staffordshire I (Onecote) by J.M. Hollis	SS73, 74, 83 and 84 R29	£24	

0.11.101.61.11.11.11.11.11.11.11.11.11.11.11.11	D04	607	
Soils in Staffordshire II (Eccleshall) by R.J.A. Jones	R31	£37	040
1:25,000 outline soil map	SJ82		£12
1:25,000 outline land use capability map			£12
Soils in Staffordshire III (Needwood Forest) by R.J.A. Jones	R80	£30	
1:25,000 coloured soil map	SK02/12		£18
Soils in Staffordshire IV (Lichfield) by J.M. Hollis	R89	£24	
1:25,000 outline soil map	SK00/10		£12
Suffolk			
Soils in Suffolk I (Risby) by C.A.H. Hodge	R107	£20	
1:25,000 outline soil map	TL76/86	220	£12
	R108	COO	212
Soils in Suffolk II (Finningham) by C.A.H. Hodge	TM06	£20	£12
1:25,000 outline soil map	TIVIOO		£1Z
Surrey			
Soils in Surrey I (Woking) by S.J. Fordham	R90	£20	
1:25,000 outline soil map	TQ05		£12
Sussex			
Soils of the West Sussex Coastal Plain	B3	£50	
1:25,000 coloured soil map (Chichester)	SU70/80		£18
1:25,000 coloured soil map (Bognor Regis)	SU90		£18
1:25,000 coloured soil map (Selsey Bill)	SZ79/89		£18
1:25,000 coloured soil map (Worthing)	TQ00/10		£18
Warwickshire			
	D10	CO4	
Soils in Warwickshire I (Leamington Spa) by W.A.D. Whitfield	R19 SP36	£24	£12
1:25,000 outline soil map		000	LIZ
Soils in Warwickshire II (Alcester) by W.A.D. Whitfield	R25	£29	0.4.0
1:25,000 outline soil map	SP05		£12
Soils in Warwickshire III by W.A.D. Whitfield and G.R. Beard	R45	£35	
1:25,000 coloured soil map (Rugby West)	SP47		£18
1:25,000 coloured soil map (Wolvey)	SP48		£18
Soils in Warwickshire IV (Nuneaton) by W.A.D. Whitfield and G.R.	R66	£39	
Beard			
1:25,000 coloured soil map	SP29/39		£18
1:25,000 coloured land use capability map	u		£18
1.20,000 coloured land doc supubliky map	Book / map	Book	Map sold
Warwickshire (continued)	reference	with	separately
Transition (continuou)	1010101100	map(s)	ooparatory
Soils in Warwickshire V (Coventry South) by G.R. Beard	R81	£30	
1:25,000 coloured soil map	SP27/37	200	£18
Soils in Warwickshire VI (Stratford-upon-Avon east) by W.A.D.	R101	£20	
Whitfield	101	220	
	SP25/35		£12
1:25,000 outline soil map	5. 25/55		~ '-
Wiltshire	1400	0.46	
Soils of the Southern Cotswolds by D.C. Findlay	M22	£40	040
1:63,360 coloured soil map (Malmesbury and Bath)	251 and 265		£18
Soils in Wiltshire I (Wilton) by D.W. Cope	R32	£37	
1:25,000 outline soil map	SU03		£12
1:25,000 outline land use capability map	11		£12
Soils in Wiltshire II (Devizes) by D.C. Findlay	R91	£20	
1:25,000 outline soil map	SU05N/06S		£12
Yorkshire, North			
Soils of the Leeds District by A. Crompton and B. Matthews	M14	£40	
1:63,360 coloured soil map	70		£18
Soils of the Market Weighton District by S.J. King and R.I.	M26	£40	3.0
		240	£18
Bradlov	106		7 10
Bradley 1:50 000 coloured soil map	106		£10

Only of the North World Magnetic D.M. Connell and W.C. Bondelow	CC12	C40	
Soils of the North York Moors by D.M. Carroll and V.C. Bendelow	SS13	£49	£18
1:100 000 coloured soil map			£18
1:100 000 coloured land use capability map		00.1	210
Soils in Yorkshire I (York east) by B. Matthews	R6	£24	040
1:25,000 outline soil map	SE65		£12
Soils in Yorkshire III by P. Bullock	R16	£33	
1:25,000 outline soil map (Escrick)	SE64		£12
1:25,000 outline soil map (Barmby Moor)	SE74		£12
Soils in North Yorkshire I (Westow) by B. Matthews	R23	£28	
1:25,000 outline soil map	SE76		£12
Soils in North Yorkshire II (Boroughbridge) by R. Hartnup	R30	£24	
1:25,000 outline soil map	SE36	~	£12
	R35	£45	~
Soils in North Yorkshire III by V.C. Bendelow and D.M. Carroll	parts of	£43	£12
1:25,000 outline soil map (Pickering Moor)	SE79/89		212
	"		£12
1:25,000 outline land use capability map (Pickering Moor)	parts of		£12
1:25,000 outline map (Troutsdale)	SE88/89/98/		212
	99		
1:25,000 outline land use capability map (Troutsdale)	"		£12
Soils in North Yorkshire IV (Selby) by R.R. Furness and S.J. King	R56	£35	
1:25,000 coloured soil map	SE63/73		£18
1:25,000 coloured land use capability map	"		£18
Soils in North Yorkshire V by V.C. Bendelow and D.M. Carroll	R58	£45	
	parts of	243	
1:25,000 coloured soil map (Upper Ryedale)	SE49 and 59		£18
4.05.000	"		£18
1:25,000 coloured land use capability map (Upper Ryedale)	SE58		£18
1:25,000 coloured soil map (Rievaulx)	"		£18
1:25,000 coloured land use capability map (Rievaulx)			210
Soils in North Yorkshire VI (Northallerton) by J.W. Allison and R.	R68	£35	
		£35	
Soils in North Yorkshire VI (Northallerton) by J.W. Allison and R.	R68 SE39	£35	£18
Soils in North Yorkshire VI (Northallerton) by J.W. Allison and R. Hartnup 1:25,000 coloured soil map		£35	£18 £18
Soils in North Yorkshire VI (Northallerton) by J.W. Allison and R. Hartnup 1:25,000 coloured soil map 1:25,000 coloured land use capability map	SE39		
Soils in North Yorkshire VI (Northallerton) by J.W. Allison and R. Hartnup 1:25,000 coloured soil map 1:25,000 coloured land use capability map Soils in North Yorkshire VII (Dalton) by R.I. Bradley and J.W.	SE39 "	£35	£18
Soils in North Yorkshire VI (Northallerton) by J.W. Allison and R. Hartnup 1:25,000 coloured soil map 1:25,000 coloured land use capability map Soils in North Yorkshire VII (Dalton) by R.I. Bradley and J.W. Allison	SE39		
Soils in North Yorkshire VI (Northallerton) by J.W. Allison and R. Hartnup 1:25,000 coloured soil map 1:25,000 coloured land use capability map Soils in North Yorkshire VII (Dalton) by R.I. Bradley and J.W.	SE39 " R87 SE47	£24	£18
Soils in North Yorkshire VI (Northallerton) by J.W. Allison and R. Hartnup 1:25,000 coloured soil map 1:25,000 coloured land use capability map Soils in North Yorkshire VII (Dalton) by R.I. Bradley and J.W. Allison 1:25,000 outline soil map	SE39 "R87 SE47 Book / map	£24 Book	£18 £12 Map sold
Soils in North Yorkshire VI (Northallerton) by J.W. Allison and R. Hartnup 1:25,000 coloured soil map 1:25,000 coloured land use capability map Soils in North Yorkshire VII (Dalton) by R.I. Bradley and J.W. Allison	SE39 " R87 SE47	£24 Book with	£18
Soils in North Yorkshire VI (Northallerton) by J.W. Allison and R. Hartnup 1:25,000 coloured soil map 1:25,000 coloured land use capability map Soils in North Yorkshire VII (Dalton) by R.I. Bradley and J.W. Allison 1:25,000 outline soil map Yorkshire, North (continued)	SE39 "R87 SE47 Book / map reference	£24 Book with map(s)	£18 £12 Map sold
Soils in North Yorkshire VI (Northallerton) by J.W. Allison and R. Hartnup 1:25,000 coloured soil map 1:25,000 coloured land use capability map Soils in North Yorkshire VII (Dalton) by R.I. Bradley and J.W. Allison 1:25,000 outline soil map Yorkshire, North (continued) Soils in North Yorkshire VIII (Wykeham Abbey) by S.J. King	SE39 " R87 SE47 Book / map reference R96	£24 Book with	£12 Map sold separately
Soils in North Yorkshire VI (Northallerton) by J.W. Allison and R. Hartnup 1:25,000 coloured soil map 1:25,000 coloured land use capability map Soils in North Yorkshire VII (Dalton) by R.I. Bradley and J.W. Allison 1:25,000 outline soil map Yorkshire, North (continued) Soils in North Yorkshire VIII (Wykeham Abbey) by S.J. King 1:25,000 outline soil map	SE39 "R87 SE47 Book / map reference	£24 Book with map(s)	£18 £12 Map sold
Soils in North Yorkshire VI (Northallerton) by J.W. Allison and R. Hartnup 1:25,000 coloured soil map 1:25,000 coloured land use capability map Soils in North Yorkshire VII (Dalton) by R.I. Bradley and J.W. Allison 1:25,000 outline soil map Yorkshire, North (continued) Soils in North Yorkshire VIII (Wykeham Abbey) by S.J. King 1:25,000 outline soil map Yorkshire, South	SE39 " R87 SE47 Book / map reference R96 SE97N/98S	£24 Book with map(s) £20	£12 Map sold separately
Soils in North Yorkshire VI (Northallerton) by J.W. Allison and R. Hartnup 1:25,000 coloured soil map 1:25,000 coloured land use capability map Soils in North Yorkshire VII (Dalton) by R.I. Bradley and J.W. Allison 1:25,000 outline soil map Yorkshire, North (continued) Soils in North Yorkshire VIII (Wykeham Abbey) by S.J. King 1:25,000 outline soil map Yorkshire, South Soils of South and West Yorkshire by D.M. Carroll, R. Hartnup	SE39 " R87 SE47 Book / map reference R96	£24 Book with map(s)	£12 Map sold separately
Soils in North Yorkshire VI (Northallerton) by J.W. Allison and R. Hartnup 1:25,000 coloured soil map 1:25,000 coloured land use capability map Soils in North Yorkshire VII (Dalton) by R.I. Bradley and J.W. Allison 1:25,000 outline soil map Yorkshire, North (continued) Soils in North Yorkshire VIII (Wykeham Abbey) by S.J. King 1:25,000 outline soil map Yorkshire, South Soils of South and West Yorkshire by D.M. Carroll, R. Hartnup and R.A. Jarvis	SE39 " R87 SE47 Book / map reference R96 SE97N/98S	£24 Book with map(s) £20	£12 Map sold separately £12
Soils in North Yorkshire VI (Northallerton) by J.W. Allison and R. Hartnup 1:25,000 coloured soil map 1:25,000 coloured land use capability map Soils in North Yorkshire VII (Dalton) by R.I. Bradley and J.W. Allison 1:25,000 outline soil map Yorkshire, North (continued) Soils in North Yorkshire VIII (Wykeham Abbey) by S.J. King 1:25,000 outline soil map Yorkshire, South Soils of South and West Yorkshire by D.M. Carroll, R. Hartnup and R.A. Jarvis 1:250,000 coloured soil map	SE39 " R87 SE47 Book / map reference R96 SE97N/98S B7	£24 Book with map(s) £20 £42	£12 Map sold separately
Soils in North Yorkshire VI (Northallerton) by J.W. Allison and R. Hartnup 1:25,000 coloured soil map 1:25,000 coloured land use capability map Soils in North Yorkshire VII (Dalton) by R.I. Bradley and J.W. Allison 1:25,000 outline soil map Yorkshire, North (continued) Soils in North Yorkshire VIII (Wykeham Abbey) by S.J. King 1:25,000 outline soil map Yorkshire, South Soils of South and West Yorkshire by D.M. Carroll, R. Hartnup and R.A. Jarvis 1:250,000 coloured soil map Soils in Yorkshire II (Armthorpe) by R.A. Jarvis	R87 SE47 Book / map reference R96 SE97N/98S B7	£24 Book with map(s) £20	£18 £12 Map sold separately £12 £12
Soils in North Yorkshire VI (Northallerton) by J.W. Allison and R. Hartnup 1:25,000 coloured soil map 1:25,000 coloured land use capability map Soils in North Yorkshire VII (Dalton) by R.I. Bradley and J.W. Allison 1:25,000 outline soil map Yorkshire, North (continued) Soils in North Yorkshire VIII (Wykeham Abbey) by S.J. King 1:25,000 outline soil map Yorkshire, South Soils of South and West Yorkshire by D.M. Carroll, R. Hartnup and R.A. Jarvis 1:250,000 coloured soil map Soils in Yorkshire II (Armthorpe) by R.A. Jarvis 1:25,000 outline soil map	SE39 " R87 SE47 Book / map reference R96 SE97N/98S B7	£24 Book with map(s) £20 £42	£18 £12 Map sold separately £12 £12 £18
Soils in North Yorkshire VI (Northallerton) by J.W. Allison and R. Hartnup 1:25,000 coloured soil map 1:25,000 coloured land use capability map Soils in North Yorkshire VII (Dalton) by R.I. Bradley and J.W. Allison 1:25,000 outline soil map Yorkshire, North (continued) Soils in North Yorkshire VIII (Wykeham Abbey) by S.J. King 1:25,000 outline soil map Yorkshire, South Soils of South and West Yorkshire by D.M. Carroll, R. Hartnup and R.A. Jarvis 1:250,000 coloured soil map Soils in Yorkshire II (Armthorpe) by R.A. Jarvis	R87 SE47 Book / map reference R96 SE97N/98S B7	£24 Book with map(s) £20 £42	£18 £12 Map sold separately £12 £12
Soils in North Yorkshire VI (Northallerton) by J.W. Allison and R. Hartnup 1:25,000 coloured soil map 1:25,000 coloured land use capability map Soils in North Yorkshire VII (Dalton) by R.I. Bradley and J.W. Allison 1:25,000 outline soil map Yorkshire, North (continued) Soils in North Yorkshire VIII (Wykeham Abbey) by S.J. King 1:25,000 outline soil map Yorkshire, South Soils of South and West Yorkshire by D.M. Carroll, R. Hartnup and R.A. Jarvis 1:250,000 coloured soil map Soils in Yorkshire II (Armthorpe) by R.A. Jarvis 1:25,000 outline soil map	R87 SE47 Book / map reference R96 SE97N/98S B7 R12 SE60	£24 Book with map(s) £20 £42	£18 £12 Map sold separately £12 £12 £18 £18
Soils in North Yorkshire VI (Northallerton) by J.W. Allison and R. Hartnup 1:25,000 coloured soil map 1:25,000 coloured land use capability map Soils in North Yorkshire VII (Dalton) by R.I. Bradley and J.W. Allison 1:25,000 outline soil map Yorkshire, North (continued) Soils in North Yorkshire VIII (Wykeham Abbey) by S.J. King 1:25,000 outline soil map Yorkshire, South Soils of South and West Yorkshire by D.M. Carroll, R. Hartnup and R.A. Jarvis 1:250,000 coloured soil map Soils in Yorkshire II (Armthorpe) by R.A. Jarvis 1:25,000 outline soil map 1:25,000 outline land use capability map	R87 SE47 Book / map reference R96 SE97N/98S B7	£24 Book with map(s) £20 £42	£18 £12 Map sold separately £12 £12 £18 £18
Soils in North Yorkshire VI (Northallerton) by J.W. Allison and R. Hartnup 1:25,000 coloured soil map 1:25,000 coloured land use capability map Soils in North Yorkshire VII (Dalton) by R.I. Bradley and J.W. Allison 1:25,000 outline soil map Yorkshire, North (continued) Soils in North Yorkshire VIII (Wykeham Abbey) by S.J. King 1:25,000 outline soil map Yorkshire, South Soils of South and West Yorkshire by D.M. Carroll, R. Hartnup and R.A. Jarvis 1:250,000 coloured soil map Soils in Yorkshire II (Armthorpe) by R.A. Jarvis 1:25,000 outline soil map 1:25,000 outline land use capability map Soils in South Yorkshire I (Maltby) by R. Hartnup 1:25,000 coloured soil map	R87 SE47 Book / map reference R96 SE97N/98S B7 R12 SE60	£24 Book with map(s) £20 £42	£18 £12 Map sold separately £12 £12 £18 £18
Soils in North Yorkshire VI (Northallerton) by J.W. Allison and R. Hartnup 1:25,000 coloured soil map 1:25,000 coloured land use capability map Soils in North Yorkshire VII (Dalton) by R.I. Bradley and J.W. Allison 1:25,000 outline soil map Yorkshire, North (continued) Soils in North Yorkshire VIII (Wykeham Abbey) by S.J. King 1:25,000 outline soil map Yorkshire, South Soils of South and West Yorkshire by D.M. Carroll, R. Hartnup and R.A. Jarvis 1:250,000 coloured soil map Soils in Yorkshire II (Armthorpe) by R.A. Jarvis 1:25,000 outline soil map 1:25,000 outline land use capability map Soils in South Yorkshire I (Maltby) by R. Hartnup 1:25,000 coloured soil map 1:25,000 coloured soil map 1:25,000 coloured soil map	R87 SE47 Book / map reference R96 SE97N/98S B7 R12 SE60	£24 Book with map(s) £20 £42	£18 £12 Map sold separately £12 £12 £18 £18
Soils in North Yorkshire VI (Northallerton) by J.W. Allison and R. Hartnup 1:25,000 coloured soil map 1:25,000 coloured land use capability map Soils in North Yorkshire VII (Dalton) by R.I. Bradley and J.W. Allison 1:25,000 outline soil map Yorkshire, North (continued) Soils in North Yorkshire VIII (Wykeham Abbey) by S.J. King 1:25,000 outline soil map Yorkshire, South Soils of South and West Yorkshire by D.M. Carroll, R. Hartnup and R.A. Jarvis 1:250,000 coloured soil map Soils in Yorkshire II (Armthorpe) by R.A. Jarvis 1:25,000 outline soil map 1:25,000 outline land use capability map Soils in South Yorkshire I (Maltby) by R. Hartnup 1:25,000 coloured soil map 1:25,000 coloured soil map 1:25,000 coloured land use capability map	R87 SE47 Book / map reference R96 SE97N/98S B7 R12 SE60 " R42 SK59	£24 Book with map(s) £20 £42 £33	£18 £12 Map sold separately £12 £12 £18 £18
Soils in North Yorkshire VI (Northallerton) by J.W. Allison and R. Hartnup 1:25,000 coloured soil map 1:25,000 coloured land use capability map Soils in North Yorkshire VII (Dalton) by R.I. Bradley and J.W. Allison 1:25,000 outline soil map Yorkshire, North (continued) Soils in North Yorkshire VIII (Wykeham Abbey) by S.J. King 1:25,000 outline soil map Yorkshire, South Soils of South and West Yorkshire by D.M. Carroll, R. Hartnup and R.A. Jarvis 1:250,000 coloured soil map Soils in Yorkshire II (Armthorpe) by R.A. Jarvis 1:25,000 outline soil map 1:25,000 outline land use capability map Soils in South Yorkshire I (Maltby) by R. Hartnup 1:25,000 coloured soil map 1:25,000 coloured land use capability map Yorkshire, West Soils of South and West Yorkshire by D.M. Carroll, R.Hartnup	R87 SE47 Book / map reference R96 SE97N/98S B7 R12 SE60	£24 Book with map(s) £20 £42	£18 £12 Map sold separately £12 £12 £18 £18
Soils in North Yorkshire VI (Northallerton) by J.W. Allison and R. Hartnup 1:25,000 coloured soil map 1:25,000 coloured land use capability map Soils in North Yorkshire VII (Dalton) by R.I. Bradley and J.W. Allison 1:25,000 outline soil map Yorkshire, North (continued) Soils in North Yorkshire VIII (Wykeham Abbey) by S.J. King 1:25,000 outline soil map Yorkshire, South Soils of South and West Yorkshire by D.M. Carroll, R. Hartnup and R.A. Jarvis 1:250,000 coloured soil map Soils in Yorkshire II (Armthorpe) by R.A. Jarvis 1:25,000 outline soil map 1:25,000 outline land use capability map Soils in South Yorkshire I (Maltby) by R. Hartnup 1:25,000 coloured soil map 1:25,000 coloured soil map 1:25,000 coloured land use capability map Yorkshire, West Soils of South and West Yorkshire by D.M. Carroll, R.Hartnup and R.A. Jarvis	R87 SE47 Book / map reference R96 SE97N/98S B7 R12 SE60 " R42 SK59	£24 Book with map(s) £20 £42 £33	£18 £12 Map sold separately £12 £12 £18 £18 £18
Soils in North Yorkshire VI (Northallerton) by J.W. Allison and R. Hartnup 1:25,000 coloured soil map 1:25,000 coloured land use capability map Soils in North Yorkshire VII (Dalton) by R.I. Bradley and J.W. Allison 1:25,000 outline soil map Yorkshire, North (continued) Soils in North Yorkshire VIII (Wykeham Abbey) by S.J. King 1:25,000 outline soil map Yorkshire, South Soils of South and West Yorkshire by D.M. Carroll, R. Hartnup and R.A. Jarvis 1:250,000 coloured soil map Soils in Yorkshire II (Armthorpe) by R.A. Jarvis 1:25,000 outline soil map 1:25,000 outline land use capability map Soils in South Yorkshire I (Maltby) by R. Hartnup 1:25,000 coloured soil map 1:25,000 coloured land use capability map Yorkshire, West Soils of South and West Yorkshire by D.M. Carroll, R.Hartnup and R.A. Jarvis	R87 SE47 Book / map reference R96 SE97N/98S B7 R12 SE60 " R42 SK59 "	£24 Book with map(s) £20 £42 £33 £39	£18 £12 Map sold separately £12 £12 £18 £18
Soils in North Yorkshire VI (Northallerton) by J.W. Allison and R. Hartnup 1:25,000 coloured soil map 1:25,000 coloured land use capability map Soils in North Yorkshire VII (Dalton) by R.I. Bradley and J.W. Allison 1:25,000 outline soil map Yorkshire, North (continued) Soils in North Yorkshire VIII (Wykeham Abbey) by S.J. King 1:25,000 outline soil map Yorkshire, South Soils of South and West Yorkshire by D.M. Carroll, R. Hartnup and R.A. Jarvis 1:250,000 coloured soil map Soils in Yorkshire II (Armthorpe) by R.A. Jarvis 1:25,000 outline soil map 1:25,000 outline land use capability map Soils in South Yorkshire I (Maltby) by R. Hartnup 1:25,000 coloured soil map 1:25,000 coloured soil map 1:25,000 coloured land use capability map Yorkshire, West Soils of South and West Yorkshire by D.M. Carroll, R.Hartnup and R.A. Jarvis	R87 SE47 Book / map reference R96 SE97N/98S B7 R12 SE60 " R42 SK59	£24 Book with map(s) £20 £42 £33	£18 £12 Map sold separately £12 £12 £18 £18 £18

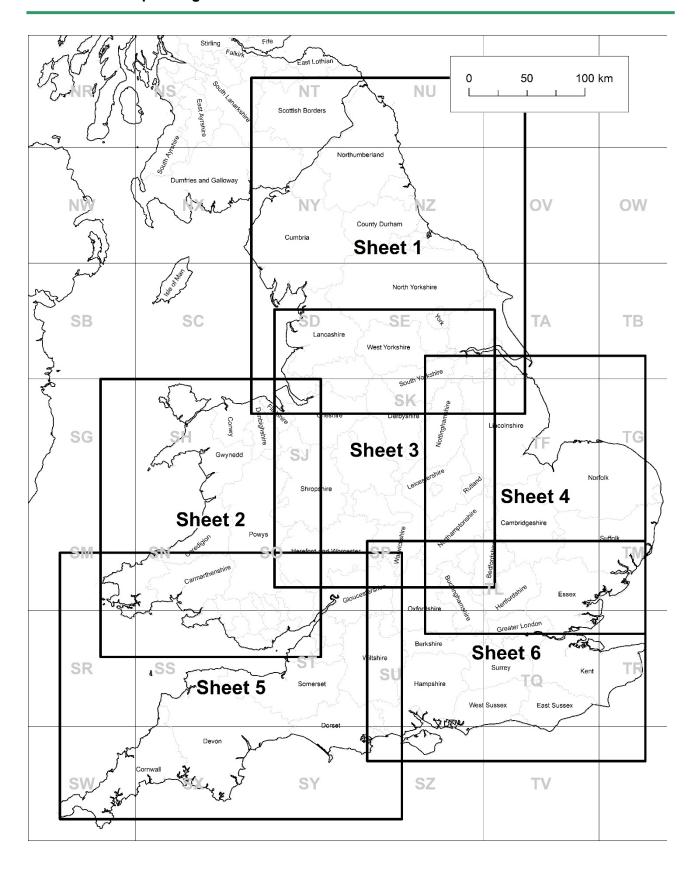
Soils of the Castleford area of Yorkshire by R. Hartnup and R.A. Jarvis	SS8 parts of	£24		
1:25,000 outline soil map	SE31/ 32/41/42		£12	

Technical and Research Reports

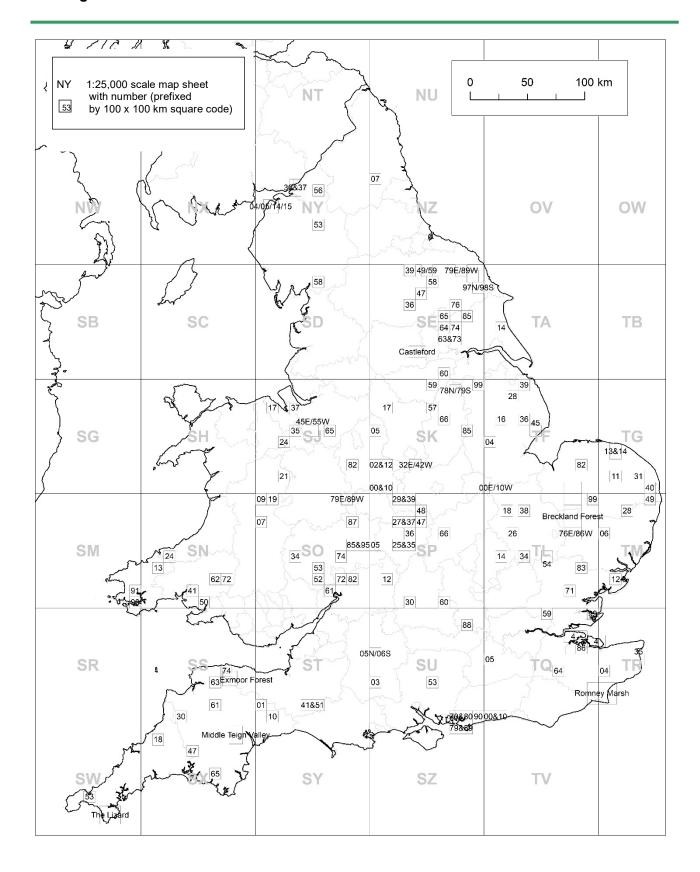
Technical monographs	Reference	Book
Soil Survey Field Handbook (Ed. J.M. Hodgson) Third Edition	TM5	£30
Soil Survey Laboratory Methods (Ed. B.W. Avery and C.L. Bascomb)	TM6	£22
Water Retention, Porosity and Density of Field Soils by D.G.M. Hall, M.J.		
Reeve, A.J. Thomasson and V.F. Wright	TM9	£22
Mineralogy of Clayey Soils in Relation to Soil Classification by B.W. Avery		
and P. Bullock	TM10	£22
Soil Water Regimes by J.D. Robson and A.J. Thomasson	TM11	£22
Grid Sampling and Computer Mapping of the Ivybridge Area, Devon, by R.		
Webster, T.R. Harrod, S.J. Staines and D.V. Hogan	TM12	£22
Soil Survey Applications (Ed. M.G. Jarvis and D. Mackney)	TM13	£22
Soil Classification for England and Wales by B.W. Avery	TM14	£22
Climatic Classification of England and Wales by V.C. Bendelow and R.		
Hartnup		
(with four maps: see page 4)	TM15	£35
An Agroclimatic Databank for England and Wales by R.J.A. Jones and A.J.		
Thomasson (with four maps: see page 4)	TM16	£35
Criteria for Differentiating Soil Series by B. Clayden and J.M. Hollis	TM17	£29
Soil Survey Methods: A Review by B.W. Avery	TM18	£29
Research reports		
Land suitability for autumn-sown determinate lupins by P.A. Siddons, R.J.A.		
Jones, J.M. Hollis, S.H. Hallett, G.F.J. Milford and T. Scott	RR1	£11
Sustaining land resources, the role of soil information in planning the		
sustainable use of land resources by T.R.E. Thompson and E. Peccol	RR2	£22
Other publications		
Down to Earth: An Introduction to Soils by Stephen Nortcliff, Leicestershire		
Museums	Number 52	£10
The Effects of Future Climatic Change on Crop Potential and Soil Tillage		
Opportunities in England and Wales by A.P. Brignall, University of Oxford,		
and M.D.A. Rounsevell		£15

Found what you were looking for?

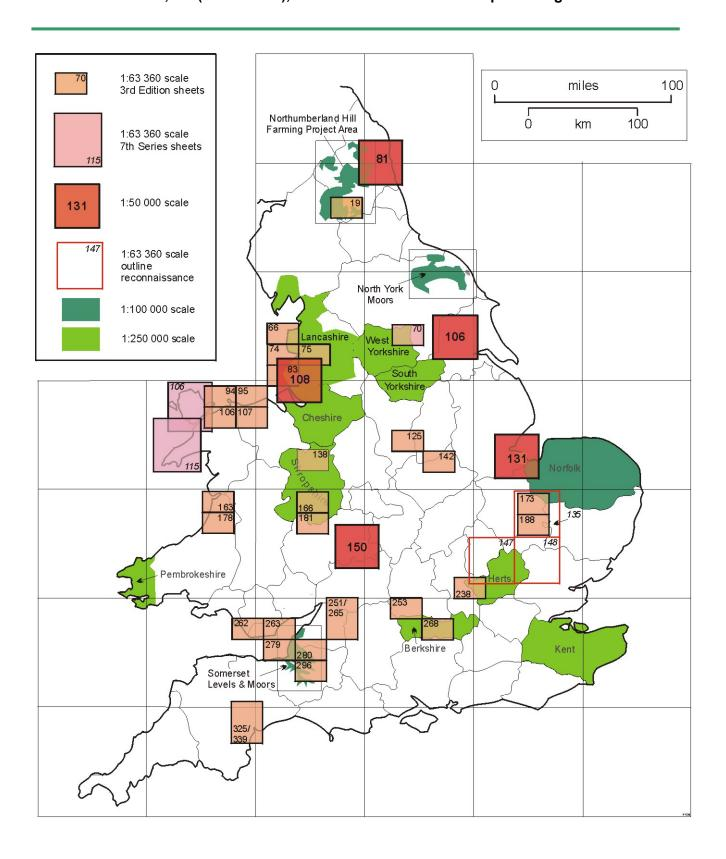
Our soils publications are extensive and cover a broad range of contemporary soil conditions across England and Wales. However, these data are the result of a process of ongoing soil survey that commenced in the 1930s. Many of the older materials we have in our archive may be available for consultation on our WOSSAC website at http://www.wossac.com, along with soil records from elsewhere in the world. Otherwise get in touch and we can assist you.



SOIL MAPS at 1:25,000 ($2\frac{1}{2}$ " to 1 mile) for England and Wales



SOIL MAPS at 1:63,360 (1" to 1 mile), 1:50 000 and small scale maps for England and Wales



Publication and Reproduction Licences

A map and information Publication Licence is required if any part of a map, map legend, report or digital product is to be included in a publication or other product. A Reproduction Licence is required for those wishing to copy CEC Soil Maps and other CEC information for business use.

Publication and Reproduction Licences are subject to terms and conditions. Licences will include a schedule specifying the details of the licence and any restrictions to the licensee's rights under the licence. Please contact the Publications Officer for further information or view our publications website at www.landis.org.uk/publications.

Paper Publications Contact

For further information regarding obtaining these paper publications please contact:

Sara Larman

Publications Officer and Administrative Coordinator

Cranfield Environment Centre,

Bullock Building (B53)

Cranfield University

Cranfield

Bedfordshire

MK43 0AL

Tel: 01234 758286

Email: landis@cranfield.ac.uk

www.landis.org.uk

Digital Data

Cranfield Environment Centre offers an extensive range of digital data products that characterise the soil resources of England and Wales. These data are available under licence and are used by a wide range of organisations involved in water, waste, environment, conservation, property, construction, minerals, insurance and food and timber production.

Full details of the digital datasets available are at http://www.landis.org.uk/data/datafamilies.cfm.

National Soil Map Package

Digital versions of the 1:250,000 scale National Soil Map describe the spatial distribution of soils across England and Wales at different scales. Options range from a precise vector representation of the original map registered to the Ordnance Survey 1:50,000 scale base map to a simplified 5x5km raster version indicative of the broad distribution of soil properties.

NATMAP vector	1:250,000 digital National Soil Map for England and Wales
NATMAP soilscapes	Reclassification of NATMAP vector into broad soil/landscape classes
NATMAP	Proportions of soil types within each 1x1km and 5x5 km grid squares across
1000 and 5000	England and Wales

Soil Types Package

Representative values of soil series and horizon properties for each of the soil types present in the NATMAP data sets describe either the whole soil, normally the top metre, or individual layers that make up the soil profile. A range of interpretation keys enable soil maps to be converted into land suitability, vulnerability and risk ratings.

SOILSERIES Info	this includes basic soil information including the modern definition of soil series
SOILSERIES	this dataset is useful for modelling and predicting the movement and
Pesticides	attenuation (fate and behaviour) of pesticides in soil, based on leaching and runoff classes
SOILSERIES	this detailed dataset contains hydrological properties of the soil and
Hydrology	associated rivers. It is useful for many types of hydrological models
SOILSERIES	this provides information on the available soil water for mainstream crops for
Agronomy	the different soil types across England and Wales
SOILSERIES Leacs	the Leacs data product is used by almost all the major water companies as
	part of their pipe replacement programme as part of their strategic Asset
	Management Plans (AMPs). Because soils are variably aggressive to pipes,
	knowing which pipes will need replacing first can save significant sums

HORIZON	these data detail the properties of each of the soil horizons (layers) from the
Fundamentals	topsoil to the parent material. Information includes textural properties along with layer thicknesses. It provides different information for the same soil
	series under different land uses
HORIZON Hydraulics	these data detail the properties of each of the soil horizons (layers) from the
	topsoil to the parent material. Information includes hydraulic properties along
	with layer thicknesses. It provides different information for the same soil
	series under different land uses

National Soil Inventory (NSI) Package

National Soil Inventory (NSI) data record the soil at each intersect on a 5x5km grid across England and Wales. The information was collected by way of a grid survey and, for each grid intersect, there is detailed point information.

NSI site	information regarding the general site conditions for each location
NSI profile	detailed soil information recorded for each distinct layer down through the soil
	profile for each location
NSI topsoil	data on a range of inorganic topsoil analyses including total and
	available/extractable nutrients and heavy metals
NSI textures	soil texture information for each point
NSI features	variables derived from the NSI profiles that can be used as parameters in
	various modelling exercises

Field Surveys

Site and profile data for auger bore samples and soil pits. The data were recorded in the field and collected during the National Soil Map and subsequent mapping projects.

Digital Datasets Contact

For further information regarding Digital Data information please contact the following persons:

For general LandIS enquiries and information on specific datasets:

Caroline Keay
Senior Information Scientist
Cranfield Environment Centre
Bullock Building (B53)
Cranfield University
Cranfield
MK43 0AL

Tel: (01234) 752992 landis@cranfield.ac.uk

For new or existing data licences, renewals, modifications or updates:

Sara Larman
Development Officer
Cranfield Environment Centre
Bullock Building (B53)
Cranfield University
Cranfield
MK43 0AL

Tel: (01234) 758286 landis@cranfield.ac.uk

Geohazards - Insurance and the Utilities sector:

Ian Truckell Senior Geospatial Technologist Cranfield Environment Centre Bullock Building (B53) Cranfield University Cranfield MK43 0AL

Tel: (01234) 754180 i.g.truckell@cranfield.ac.uk

Software Tools

CatchIS - Catchment Information System

CatchIS is a tool for planning the strategic and operational management of both surface and underground waters (aquifers) and for intervention in the management of land where appropriate. CatchIS is aimed at those characterising catchment conditions for instance in addressing the requirements of the Water Framework Directive. http://www.landis.org.uk/services/catchis.html

LEACS - Land Evaluation for Corrosivity and Shrinkage

Cranfield have created a valuable software tool to assist in the planning and maintenance of underground assets such as pipe work, ducts, cables and any other ferrous materials subject to corrosive attack from soil and water. LEACS provides spatial risk assessments of potential damage to such assets and can be used as a key component of Asset Management Plans (AMP). http://www.landis.org.uk/services/leacs.html

Software Tools Contact

For further information regarding Digital Data information please contact:

The data lease team as above

~ or ~

Professor Stephen Hallett

Chair of Applied Environmental Informatics Cranfield Environment Centre Bullock Building (B53) Cranfield University Cranfield MK43 0AL

Tel: (01234) 754287 s.hallett@cranfield.ac.uk

Accessing LandIS data electronically

Mapshop

http://www.landis.org.uk/mapshop.cfm - The Cranfield Mapshop is a web portal managed and operated by Cranfield Innovative Manufacturing Ltd. Using this website allows you to purchase high quality, up-to-date geographical data, including soils maps, interpreted soil maps, aerial photography and height data. Other datasets and types of data are continually added to the website so it is always worth coming back to see what's new. The Cranfield Mapshop offers the ability to search and view your area of interest then purchase digital maps, orthorectified aerial photography. It also offers digital height data in the form of Digital Terrain and Surface Models. The digital products can be downloaded from our secure server. Please note the system is only available for purchases of around 3000 km2 or less. Bona-fide researchers and Charities are able to purchase the data with a 99% reduction on the royalty cost. If you register as a bona-fide researcher, please provide details of the research and project you require the data for each time, as we need to authorise such purchases.

Other Online Resources from Cranfield University

SoilScapes Viewer

http://www.landis.org.uk/services/soilscapes.html - A freely available and accessible simplified edition of the national soil map has been placed online and made available as a resource for investigating the soil resources of your region. The Soil-Scapes viewer presents an easy-to-use window onto the soils of England and Wales. You can search a location by Postcode or grid reference and see the soil types and the properties of the soils.

Soil Site Reporter

<u>http://www.landis.org.uk/services/soil-site-reporter.html</u> - A customised reporting module, which for a modest fee provides extensive soil and environmental information for a selected area of interest, for instance a Postcode.

Soils Guide

http://www.landis.org.uk/soilsguide/index.cfm - An interactive guide to explore the various soils of England and Wales. You can use the tool to 'drill down' into the various recognised soils categories to understand their composition and properties.

Soil Alerts for the Sustainable Management of Soil

http://www.landis.org.uk/soilsguide/soil_alerts.cfm - Soil Alerts are intended to draw attention to certain characteristics of soils that are likely to be significant to the outcome of environmental and engineering projects. They are linked to both soil associations and series which are found in the Soils Guide section of LandIS.

World Soil Survey Archive and Catalogue - WOSSAC

http://www.wossac.com – WOSSAC is an extensive international archive of many thousands of soil-related artefacts including maps, books, reports, surveys, GIS data and satellite imagery relating to over 25,600 items from nearly 386 territories worldwide with items, most unique, stretching back from the present day to 1848. Cranfield University have brought these items together in a curated and managed archive which is made available for stakeholders and scholars.

Soil-Net.com

http://www.soil-net.com - Soil-Net.com is a free and compelling environmental Internet resource for Key Stages 1-4 providing teachers and students extensive curriculum-based information about soil. As one of the three major natural resources, alongside air and water, soil is vital to the existence of life on earth. Soil-Net.com will help you discover what soil is, the teeming life in soil and about the many environmental threats facing soils. Remember, soil is all around us, just under our feet!

Soilsworldwide.net

<u>http://www.soilsworldwide.net</u> - A free soils-related resource for researchers wishing to learn about soil. Soilsworldwide also presents the extensive SoilPIC collection of soil profile and landscape photography from around the world.

~~~

By agreement with the Government, the Cranfield Environment Centre of Cranfield University (<a href="www.landis.org.uk">www.landis.org.uk</a>) is the sole supplier of national soil data for England and Wales. Soils data for Great Britain are available through a partnership with the James Hutton Institute in Scotland.

Within Cranfield University, CEC incorporates the former National Soil Resources Institute and the Soil Survey and Land Research Centre.

CEC data are available under annual renewable licence on payment of a licence fee. This comprises a one-off preparation and administration fee and a renewable annual royalty charge. Under an agreement with the Government, royalty concessions are available for bona fide research users and Crown departments and their contractors. Every attempt is made to supply data in the desired format. The information contained in this brochure was correct at the time of going to press\*.

<sup>\*</sup>Errors and Omissions excepted